UPDATE 1050HRS:

In response to Winter Storm **Orlena**, the Pennsylvania Department of Transportation requests your assistance in notifying the traveling public of the following restrictions in effect as of **02/02/2021** @ **1050HRS**. All restrictions have been approved by PennDOT Area Command.

Please see the following attached documents:

- Vehicle Restriction & Tier InfoGraphic (Updated 2021)
- 2020-2021 PennDOT Winter Weather CMS Messaging Guidance

To view the most up-to-date PennDOT 511PA Restrictions Map, select the link provided – https://www.511pa.com/webmap_vehicle_restrict.aspx

- Highlighted information represents newly added/modified restriction information
- o Strikethroughs represent restrictions that have been lifted/terminated
- Tier 1 No Empty CMV
 - PA 33 Entire Length
 - o I-78 from PA 33 to New Jersey State Line
 - o I-80 from PA 33 to New Jersey State Line
 - I-81 from I-80 to New York State Line
- Tier 4 ALL CMV Banned
 - o I-80 from I-81 to PA 33
 - I-84 Entire Length

o I-380 Entire Length

- 45 MPH w/ CMV Right Lane Only
 - **0-US 15 from Maryland State Line to PA 581**
 - **0-US 22/322 from I-81 to PA 75**
 - **○**-US 30 from US 15 to PA 23
 - o PA 33 Entire Length
 - o I-78 from PA 33 to New Jersey State Line
 - I-80 from PA 33 to New Jersey State Line
 - I-81 from I-80 to New York Line
 - **⊕_I-83 Entire Length**
 - o I-84 Entire Length
 - **-- I-283 Entire Length**
 - **○**_US 222 from US 30 to PA 737
 - US 222 from PA 272/PA 568 to PA 737
 - →PA 283 Entire Length
 - **○-US 322 from I-83 to Dauphin/Lebanon County Line**
 - o I-380 Entire Length
 - **○-PA 581 Entire Length**

Please update/activate all CMS boards (that apply) with ACTIVE Restriction information ASAP!

If you have questions or concerns, please contact the Statewide Traffic Management Center (STMC) at RA-PDSTMC@pa.gov or (717) 346-4400.

Thank you in advance!

AH/BW

UPDATE 0950HRS:

In response to Winter Storm **Orlena**, the Pennsylvania Department of Transportation requests your assistance in notifying the traveling public of the following restrictions in effect as of **02/02/2021** @ **1000HRS**. All restrictions have been approved by PennDOT Area Command.

Please see the following attached documents:

- Vehicle Restriction & Tier InfoGraphic (Updated 2021)
- 2020-2021 PennDOT Winter Weather CMS Messaging Guidance

To view the most up-to-date PennDOT 511PA Restrictions Map, select the link provided – https://www.511pa.com/webmap_vehicle_restrict.aspx

- o Highlighted information represents newly added/modified restriction information
- o Strikethroughs represent restrictions that have been lifted/terminated
- Tier 1 No Empty CMV
 - o PA 33 Entire Length
 - o I-78 from PA 33 to New Jersey State Line
 - I-80 from PA 33 to New Jersey State Line
 - o I-81 from I-80 to New York State Line

- Tier 4 ALL CMV Banned
 - I-80 from I-81 to PA 33
 - o I-84 Entire Length
 - o I-380 Entire Length
- 45 MPH w/ CMV Right Lane Only
 - o US 15 from Maryland State Line to PA 581
 - **OUS 22/322 from I-81 to PA 75**
 - o US 30 from US-15 to PA 23
 - o PA 33 Entire Length
 - I-78 PA 33 to New Jersey State Line
 - o I-80 from PA 33 to New Jersey State Line
 - I-81 from I-80 to New York Line
 - I-83 Entire Length
 - o I-84 Entire Length
 - o I-283 Entire Length
 - o US 222 from US-30 to PA 737
 - o PA 283 Entire Length
 - o US 322 from I-83 to Dauphin/Lebanon County Line
 - o I-380 Entire Length
 - **US 422 from US 222 to US 202**
 - o PA 581 Entire Length

If you have questions or concerns, please contact the Statewide Traffic Management Center (STMC) at

AH/BW

UPDATE 0907HRS:

In response to Winter Storm **Orlena**, the Pennsylvania Department of Transportation requests your assistance in notifying the traveling public of the following restrictions in effect as of **02/02/2021** @ **0905HRS**. All restrictions have been approved by PennDOT Area Command.

Please see the following attached documents:

- Vehicle Restriction & Tier InfoGraphic (Updated 2021)
- 2020-2021 PennDOT Winter Weather CMS Messaging Guidance

To view the most up-to-date PennDOT 511PA Restrictions Map, select the link provided – https://www.511pa.com/webmap_vehicle_restrict.aspx

- Highlighted information represents newly added restriction information
- o Strikethroughs represent restrictions that have been lifted/terminated
- Tier 1 No Empty CMV
 - **○** US 22 from I-78 to New Jersey State Line
 - o PA 33 Entire Length
 - **0-I-76 from I-276 to PA 611**

- <mark>⊙_**I-78 Entire Length**</mark>
- I-78 from PA 33 to New Jersey State Line
- I-80 from PA 33 to New Jersey State Line
- I-81 from I-80 to New York State Line
- **⊖_I-295 Entire Length**
- **○-I-476 From I-95 to I-276**
- <mark>→ I-676 Entire Length</mark>
- Tier 4 ALL CMV Banned
 - **○**-I-80 from I-180 to New Jersey State Line
 - I-80 from I-81 to PA 33
 - **○-I-81 from I-78 to New York State Line**
 - I-84 Entire Length
 - I-380 Entire Length
- 45 MPH w/ CMV Right Lane Only
 - **⊖_US 1 Entire Length**
 - **Our Second State 1 Our Second State 1 Our Second Seco**
 - **0-US 22 from I-78 to New Jersey State Line**
 - **0-US 22/322 from I-81 to US 322 State College**
 - US 22/322 from I-81 to PA 75
 - US 30 from US-15 to PA 23
 - o PA 33 Entire Length

- <mark>⊖_PA 63 Entire Length</mark>
- **0-1-76 Entire Length (Non-PA Turnpike)**
- O—I-78 Entire Length
- I-78 PA 33 to New Jersey State Line
- <mark>o_I-80 from I-99 to New Jersey State Line</mark>
- I-80 from PA 33 to New Jersey State Line
- **0-I-81 from Maryland Line to New York Line**
- I-81 from I-80 to New York Line
- I-83 Entire Length
- o I-84 Entire Length
- **⊖_I-95 Entire Length**
- <mark>→-I-176 Entire Length</mark>
- **○I-180 Entire Length**
- I-283 Entire Length
- **○I-295 Entire Length**
- o US 222 from US-30 to PA 737
- o PA 283 Entire Length
- **○**-**PA 309 from I-78 to PA 611**
- **Our Second Seco**
- I-380 Entire Length
- o US 422 from US 222 to US 202
- **○**-I-476 Entire Length (Non-PA Turnpike)
- o PA 581 Entire Length
- <mark>→-I-676 Entire Length</mark>

Please update/activate all CMS boards (that apply) with ACTIVE Restriction information ASAP!

If you have questions or concerns, please contact the Statewide Traffic Management Center (STMC) at RA-PDSTMC@pa.gov or (717) 346-4400.

Thank you in advance!

AH/BW

UPDATE 0655 HRS:

In response to Winter Storm **Orlena**, the Pennsylvania Department of Transportation requests your assistance in notifying the traveling public of the following restrictions in effect as of **02/02/2021** @ **0700 HRS**. All restrictions have been approved by PennDOT Area Command.

Please see the following attached documents:

- Vehicle Restriction & Tier InfoGraphic (Updated 2021)
- 2020-2021 PennDOT Winter Weather CMS Messaging Guidance

To view the most up-to-date PennDOT 511PA Restrictions Map, select the link provided – https://www.511pa.com/webmap_vehicle_restrict.aspx

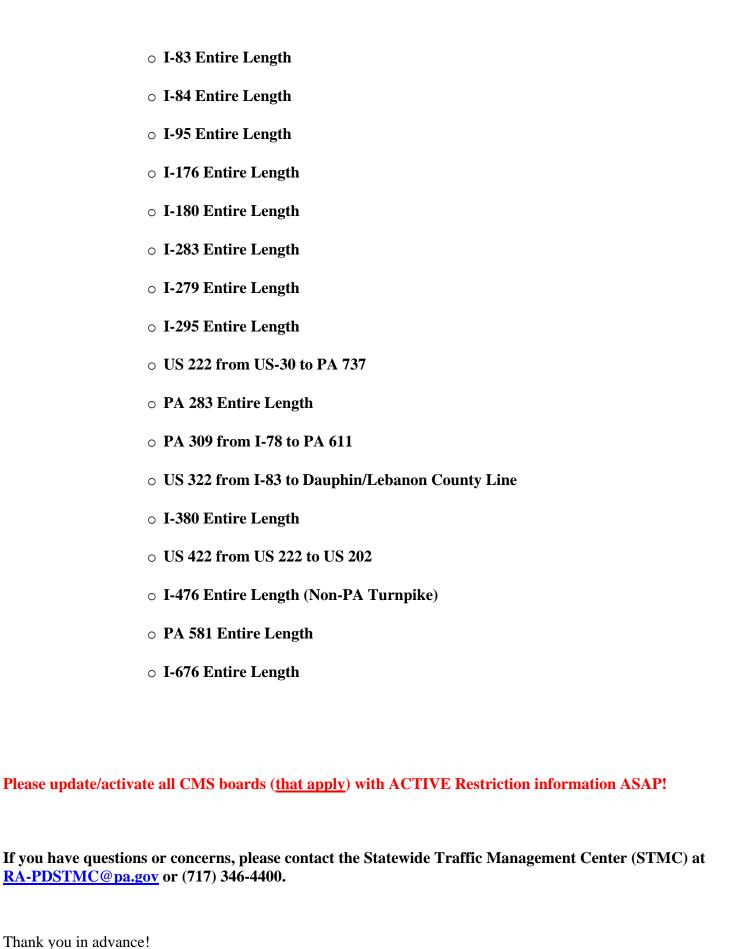
- Highlighted information represents newly added restriction information
- Tier 1 No Empty CMV
 - o US 22 from I-78 to New Jersey State Line
 - o PA 33 Entire Length

- o I-76 from I-276 to PA 611
- o I-78 Entire Length
- o I-95 Entire Length
- o I-295 Entire Length
- o I-476 From I-95 to I-276
- o I-676 Entire Length

• Tier 4 – ALL CMV Banned

- o I-80 from I-180 to New Jersey State Line
- I-81 from I-78 to New York State Line
- o I-84 Entire Length
- o I-380 Entire Length
- 45 MPH w/ CMV Right Lane Only
 - **Our Solution** US 1 Entire Length
 - **o** US 15 from Maryland State Line to PA 581

 - o US 22/322 from I-81 to US 322 State College
 - US 30 from US-15 to PA 23
 - PA 33 Entire Length
 - o PA 63 Entire Length
 - **o I-76 Entire Length (Non-PA Turnpike)**
 - o I-78 Entire Length
 - o I-80 from I-99 to New Jersey State Line
 - **o I-81 from Maryland Line to New York Line**



UPDATE 0645 HRS:

In response to Winter Storm **Orlena**, the Pennsylvania Department of Transportation requests your assistance in notifying the traveling public of the following restrictions in effect as of **02/02/2021** @ **0645 HRS**. All restrictions have been approved by PennDOT Area Command.

Please see the following attached documents:

- Vehicle Restriction & Tier InfoGraphic (Updated 2021)
- 2020-2021 PennDOT Winter Weather CMS Messaging Guidance

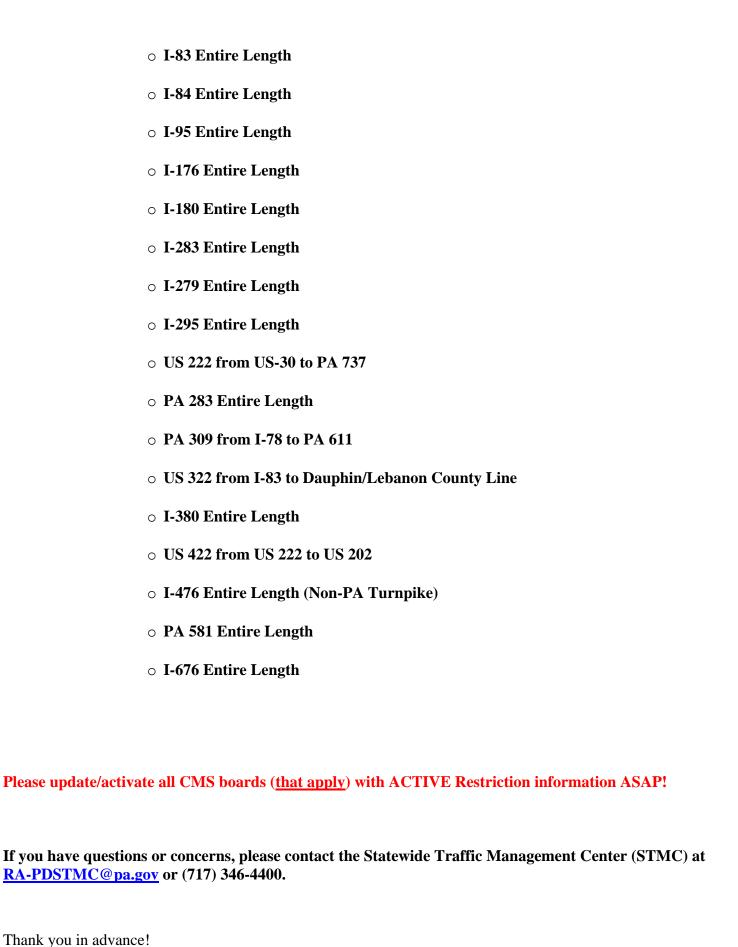
To view the most up-to-date PennDOT 511PA Restrictions Map, select the link provided – https://www.511pa.com/webmap_vehicle_restrict.aspx

- Highlighted information represents newly added restriction information
- o Strikethroughs represent restrictions that have been lifted/terminated
- Tier 1 No Empty CMV
 - **OUS 22 from I-78 to New Jersey State Line**
 - PA 33 Entire Length
 - o I-76 from I-276 to PA 611
 - I-78 Entire Length
 - I-81 from I-78 to New York State Line
 - o I-95 Entire Length
 - o I-295 Entire Length

- o I-476 From I-95 to I-276
- I-676 Entire Length
- Tier 4 ALL CMV Banned
 - **0-US 22 from I-78 to New Jersey State Line**
 - <mark>←PA 33 Entire Length</mark>

 - o I-80 from I-180 to New Jersey State Line
 - **→ I-81 from I-83 to New York State Line**
 - o I-84 Entire Length
 - o I-380 Entire Length
- 45 MPH w/ CMV Right Lane Only
 - **Our Solution** US 1 Entire Length
 - **Our Second State 1 Our Second State 1 Our Second Seco**

 - o US 22/322 from I-81 to US 322 State College
 - US 30 from US-15 to PA 23
 - PA 33 Entire Length
 - PA 63 Entire Length
 - **o I-76 Entire Length (Non-PA Turnpike)**
 - o I-78 Entire Length
 - o I-80 from I-99 to New Jersey State Line
 - o I-81 from Maryland Line to New York Line



AH/BW

UPDATE 0200 HRS:

In response to Winter Storm **Orlena**, the Pennsylvania Department of Transportation requests your assistance in notifying the traveling public of the following restrictions in effect as of **02/02/2021** @ **0200 HRS**. All restrictions have been approved by PennDOT Area Command.

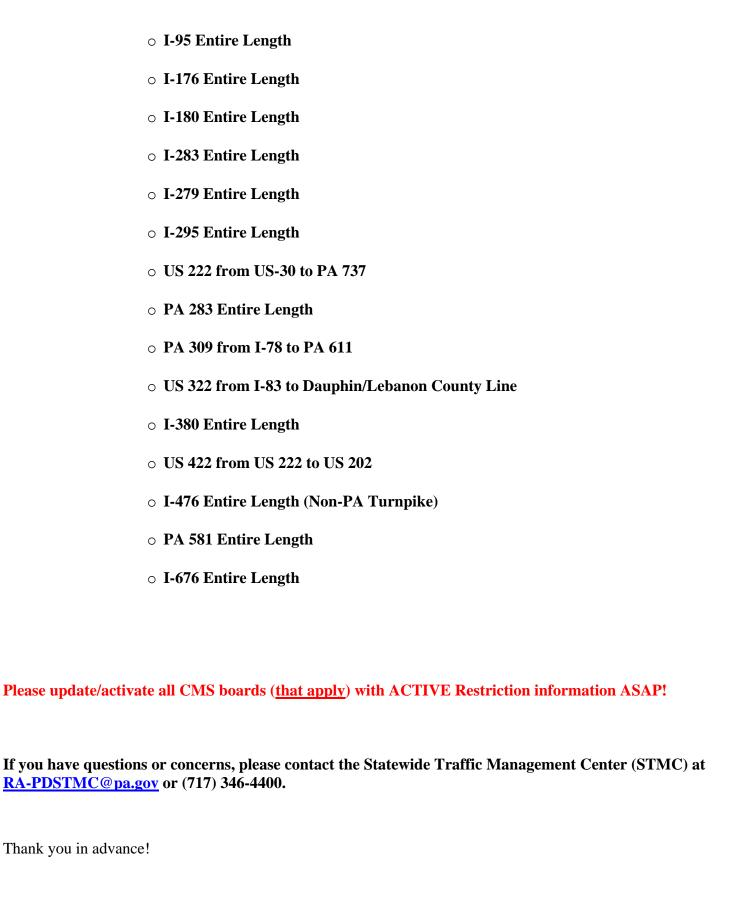
Please see the following attached documents:

- Vehicle Restriction & Tier InfoGraphic (Updated 2021)
- 2020-2021 PennDOT Winter Weather CMS Messaging Guidance

To view the most up-to-date PennDOT 511PA Restrictions Map, select the link provided – https://www.511pa.com/webmap_vehicle_restrict.aspx

- Highlighted information represents newly added restriction information
- o Strikethroughs represent restrictions that have been lifted/terminated
- Tier 1 No Empty CMV
 - o I-76 from I-276 to PA 611
 - o I-95 Entire Length
 - o I-295 Entire Length
 - I-476 From I-95 to I-276
 - o I-676 Entire Length
- Tier 4 ALL CMV Banned

- o US 22 from I-78 to New Jersey State Line
- o PA 33 Entire Length
- o I-78 Entire Length
- o I-80 from I-99 to New Jersey State Line
- <mark>--I-81 Entire Length</mark>
- I-81 from I-83 to New York State Line
- o I-84 Entire Length
- O_I-283 Entire Length
- I-380 Entire Length
- 45 MPH w/ CMV Right Lane Only
 - **Our Solution** US 1 Entire Length
 - **Our Second State 1 Our Second State 1 Our Second Seco**
 - o US 22 from I-78 to New Jersey State Line
 - o US 22/322 from I-81 to US 322 State College
 - **OUS 30 from US-15 to PA 23**
 - PA 33 Entire Length
 - PA 63 Entire Length
 - **o I-76 Entire Length (Non-PA Turnpike)**
 - o I-78 Entire Length
 - I-80 from I-99 to New Jersey State Line
 - **o I-81 from Maryland Line to New York Line**
 - o I-83 Entire Length
 - o I-84 Entire Length



CORRECTION 1949 HRS:

In response to Winter Storm **Orlena**, the Pennsylvania Department of Transportation requests your assistance in notifying the traveling public of the following restrictions in effect as of **02/01/2021** @ **1949 HRS**. All restrictions have been approved by PennDOT Area Command.

Please see the following attached documents:

- Vehicle Restriction & Tier InfoGraphic (Updated 2021)
- 2020-2021 PennDOT Winter Weather CMS Messaging Guidance

To view the most up-to-date PennDOT 511PA Restrictions Map, select the link provided – https://www.511pa.com/webmap_vehicle_restrict.aspx

- Highlighted information represents newly added restriction information
- o Strikethroughs represent restrictions that have been lifted/terminated
- Tier 1 No Empty CMV
 - o I-76 from I-276 to PA 611
 - I-95 Entire Length
 - I-295 Entire Length
 - I-476 From I-95 to I-276
 - o I-676 Entire Length
- Tier 3 No Empty & Doubles (Chains on Board Required)

• Tier 4 – ALL CMV Banned

- o US 22 from I-78 to New Jersey State Line
- o PA 33 Entire Length
- o I-78 Entire Length
- o I-80 from I-99 to New Jersey State Line
- o I-81 Entire Length
- o I-83 Entire Length
- o I-84 Entire Length
- o I-283 Entire Length
- I-380 Entire Length

• 45 MPH w/ CMV Right Lane Only

- **Our Signature 1 Our Signature US 1 Entire Length**
- o US 22 from I-78 to New Jersey State Line
- o US 22/322 from I-81 to US 322 State College
- **OUS 30 from US-15 to PA 23**
- o PA 33 Entire Length
- o PA 63 Entire Length
- **o I-76 Entire Length (Non-PA Turnpike)**
- o I-78 Entire Length
- I-80 from I-99 to New Jersey State Line
- **o I-81 from Maryland Line to New York Line**
- I-83 Entire Length
- o I-84 Entire Length

o I-95 Entire Length
○ I-176 Entire Length
o I-180 Entire Length
o I-283 Entire Length
o I-279 Entire Length
o I-295 Entire Length
 US 222 from US-30 to PA 737
o PA 283 Entire Length
o PA 309 from I-78 to PA 611
○ US 322 from I-83 to Dauphin/Lebanon County Line
○ I-380 Entire Length
 US 422 from US 222 to US 202
o I-476 Entire Length (Non-PA Turnpike)
o PA 581 Entire Length
○ I-676 Entire Length
Please update/activate all CMS boards (that apply) with ACTIVE Restriction information ASAP!
If you have questions or concerns, please contact the Statewide Traffic Management Center (STMC) at RA-PDSTMC@pa.gov or (717) 346-4400.
Thank you in advance!
(DG/KL)

UPDATE 1856 HRS:

In response to Winter Storm **Orlena**, the Pennsylvania Department of Transportation requests your assistance in notifying the traveling public of the following restrictions in effect as of **02/01/2021** @ **HRS**. All restrictions have been approved by PennDOT Area Command.

Please see the following attached documents:

- Vehicle Restriction & Tier InfoGraphic (Updated 2021)
- 2020-2021 PennDOT Winter Weather CMS Messaging Guidance

To view the most up-to-date PennDOT 511PA Restrictions Map, select the link provided – https://www.511pa.com/webmap_vehicle_restrict.aspx

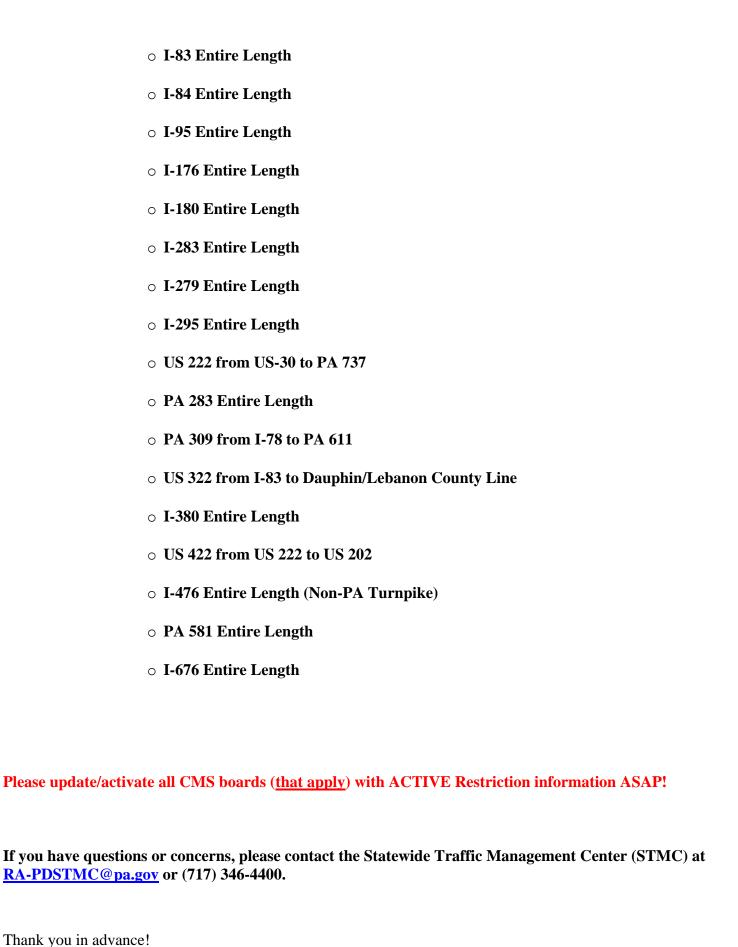
- Highlighted information represents newly added restriction information
- o Strikethroughs represent restrictions that have been lifted/terminated
- Tier 1 No Empty CMV
 - **0-1-70 from PA Turnpike to Maryland State Line**
 - o I-76 from I-276 to PA 611
 - I-95 Entire Length
 - I-476 From I-95 to I-276
 - I-676 Entire Length
- Tier 3 No Empty & Doubles (Chains on Board Required)

• Tier 4 – ALL CMV Banned

- o US 22 from I-78 to New Jersey State Line
- o PA 33 Entire Length
- o I-78 Entire Length
- o I-80 from I-99 to New Jersey State Line
- o I-81 Entire Length
- o I-83 Entire Length
- o I-84 Entire Length
- o I-283 Entire Length
- o I-380 Entire Length

• 45 MPH w/ CMV Right Lane Only

- **Our Signature 1 Our Signature Our Signatu**
- **Our Second State Second Secon**
- o US 22 from I-78 to New Jersey State Line
- o US 22/322 from I-81 to US 322 State College
- **OUS 30 from US-15 to PA 23**
- o PA 33 Entire Length
- o PA 63 Entire Length
- **0-I-70 from Maryland State Line to PA Turnpike (I-76)**
- I-76 Entire Length (Non-PA Turnpike)
- o I-78 Entire Length
- o I-80 from I-99 to New Jersey State Line
- o I-81 from Maryland Line to New York Line





UPDATE 1732 HRS:

In response to Winter Storm **Orlena**, the Pennsylvania Department of Transportation requests your assistance in notifying the traveling public of the following restrictions in effect as of **02/01/2021** @ **HRS**. All restrictions have been approved by PennDOT Area Command.

Please see the following attached documents:

- Vehicle Restriction & Tier InfoGraphic (Updated 2021)
- 2020-2021 PennDOT Winter Weather CMS Messaging Guidance

To view the most up-to-date PennDOT 511PA Restrictions Map, select the link provided – https://www.511pa.com/webmap_vehicle_restrict.aspx

Pennsylvania Restrictions: (See below)

- Highlighted information represents newly added restriction information
- o Strikethroughs represent restrictions that have been lifted/terminated
- Tier 1 No Empty CMV

0

- o I-70 from PA Turnpike to Maryland State Line
- o I-76 from I-276 to PA 611

- <mark>→-I-80 from I-79 to I-99</mark>
- o I-95 Entire Length
- □ I-99 Entire Length
- I-476 From I-95 to I-276
- o I-676 Entire Length
- Tier 3 No Empty & Doubles (Chains on Board Required)
- Tier 4 ALL CMV Banned
 - o US 22 from I-78 to New Jersey State Line
 - o PA 33 Entire Length
 - o I-78 Entire Length
 - o I-80 from I-99 to New Jersey State Line
 - o I-81 Entire Length
 - o I-83 Entire Length
 - o I-84 Entire Length
 - o I-283 Entire Length
 - o I-380 Entire Length
- 45 MPH w/ CMV Right Lane Only
 - o US 1 Entire Length
 - **o** US 15 from Maryland State Line to PA 581
 - **Our Second Seco**
 - o US 22/322 from I-81 to US 322 State College
 - o US 30 from US-15 to PA 23

- o PA 33 Entire Length
- o PA 63 Entire Length
- o I-70 from Maryland State Line to PA Turnpike (I-76)
- I-76 Entire Length (Non-PA Turnpike)
- I-78 Entire Length
- **0-1-80 from US 219 to New Jersey State Line**
- **o I-80 from I-99 to New Jersey State Line**
- o I-81 from Maryland Line to New York Line
- I-83 Entire Length
- I-84 Entire Length
- I-95 Entire Length
- <mark>← I-99 Entire Length</mark>
- o I-176 Entire Length
- I-180 Entire Length
- o I-283 Entire Length
- I-279 Entire Length
- I-295 Entire Length
- o US 222 from US-30 to PA 737
- o PA 283 Entire Length
- o PA 309 from I-78 to PA 611
- o I-380 Entire Length
- o US 422 from US 222 to US 202
- o I-476 Entire Length (Non-PA Turnpike)
- o PA 581 Entire Length

o I-676 Entire Length

Please update/activate all CMS boards (that apply) with ACTIVE Restriction information ASAP!
If you have questions or concerns, please contact the Statewide Traffic Management Center (STMC) at RA-PDSTMC@pa.gov or (717) 346-4400.
Thank you in advance!
(DG/JS)
UPDATE 1343 HRS:

In response to Winter Storm **Orlena**, the Pennsylvania Department of Transportation requests your assistance in notifying the traveling public of the following restrictions in effect as of **02/01/2021** @ **1400 HRS**. All restrictions have been approved by PennDOT Area Command.

Please see the following attached documents:

- Vehicle Restriction & Tier InfoGraphic (Updated 2021)
- 2020-2021 PennDOT Winter Weather CMS Messaging Guidance

To view the most up-to-date PennDOT 511PA Restrictions Map, select the link provided – https://www.511pa.com/webmap_vehicle_restrict.aspx

Pennsylvania Restrictions: (See below)

• Highlighted information represents newly added restriction information

- o Strikethroughs represent restrictions that have been lifted/terminated
- Tier 1 No Empty CMV

0

- o I-70 from PA Turnpike to Maryland State Line
- I-76 from I-276 to PA 611
- I-80 from I-79 to I-99
- I-95 Entire Length
- I-99 Entire Length
- I-476 From I-95 to I-276
- I-676 Entire Length
- Tier 3 No Empty & Doubles (Chains on Board Required)
 - **0-1-81 from Maryland State Line to 1-78**

 - O I-283 Entire Length
- Tier 4 ALL CMV Banned
 - o US 22 from I-78 to New Jersey State Line
 - o PA 33 Entire Length
 - o I-78 Entire Length
 - o I-80 from I-99 to New Jersey State Line
 - **○-I-81 from I-78 to New York State Line**
 - I-81 Entire Length
 - I-83 Entire Length

- o I-84 Entire Length
- I-283 Entire Length
- o I-380 Entire Length
- 45 MPH w/ CMV Right Lane Only
 - **Our Solution** Our Length
 - o US 15 from Maryland State Line to PA 581
 - o US 22 from I-78 to New Jersey State Line
 - o US 22/322 from I-81 to US 322 State College
 - \circ US 30 from US-15 to PA 23
 - o PA 33 Entire Length
 - o PA 63 Entire Length
 - o I-70 from Maryland State Line to PA Turnpike (I-76)
 - **o I-76 Entire Length (Non-PA Turnpike)**
 - o I-78 Entire Length
 - o I-80 from US 219 to New Jersey State Line
 - o I-81 from Maryland Line to New York Line
 - o I-83 Entire Length
 - o I-84 Entire Length
 - o I-95 Entire Length
 - o I-99 Entire Length
 - o I-176 Entire Length
 - o I-180 Entire Length
 - o I-283 Entire Length
 - o I-279 Entire Length

 US 222 from US-30 to PA 737
o PA 283 Entire Length
o PA 309 from I-78 to PA 611
○ US 322 from I-83 to Dauphin/Lebanon County Line
⊙_I-376 from Exit 48 - PA 151 to I-79
○ I-380 Entire Length
 US 422 from US 222 to US 202
○ I-476 Entire Length (Non-PA Turnpike)
o PA 581 Entire Length
o I-676 Entire Length
Please update/activate all CMS boards (that apply) with ACTIVE Restriction information ASAP!
If you have questions or concerns, please contact the Statewide Traffic Management Center (STMC) at RA-PDSTMC@pa.gov or (717) 346-4400.
Thank you in advance!
(DG/JS)
UPDATE 1200HRS:

o I-295 Entire Length

In response to Winter Storm **Orlena**, the Pennsylvania Department of Transportation requests your assistance in notifying the traveling public of the following restrictions in effect as of **02/01/2021** @ **1200HRS**. All restrictions have been approved by PennDOT Area Command.

Please see the following attached documents:

- Vehicle Restriction & Tier InfoGraphic (Updated 2021)
- 2020-2021 PennDOT Winter Weather CMS Messaging Guidance

To view the most up-to-date PennDOT 511PA Restrictions Map, select the link provided – https://www.511pa.com/webmap_vehicle_restrict.aspx

- Highlighted information represents newly added restriction information
- o Strikethroughs represent restrictions that have been lifted/terminated
- Tier 1 No Empty CMV
 - **o I-70 from PA Turnpike to Maryland State Line**
 - **I-80 from I-79 to I-99**
 - o I-99 Entire Length
- Tier 3 No Empty & Doubles (Chains on Board Required)
 - <mark>→-I-80 from I-99 to I-81</mark>
 - **○-I-81 from Maryland State Line to I-84**
 - **o I-81 from Maryland State Line to I-78**
 - I-83 Entire Length
 - o I-283 Entire Length

• Tier 4 – ALL CMV Banned

- o US 22 from I-78 to New Jersey State Line
- o PA 33 Entire Length
- o I-78 Entire Length
- **0**—I-80 from I-81 to New Jersey State Line
- I-80 from I-99 to New Jersey State Line
- **○**_I-81 from I-84 to New York State Line
- I-81 from I-78 to New York State Line
- o I-84 Entire Length
- I-380 Entire Length

• 45 MPH w/ CMV Right Lane Only

- **Our Signature 1 Our Signature US 1 Entire Length**
- **Our Second State 1 Our Second State 1 Our Second Seco**
- o US 22 from I-78 to New Jersey State Line
- o US 22/322 from I-81 to US 322 State College
- **OUS 30 from US-15 to PA 23**
- o PA 33 Entire Length
- PA 63 Entire Length
- o I-70 from Maryland State Line to PA Turnpike (I-76)
- I-76 Entire Length (Non-PA Turnpike)
- o I-78 Entire Length
- **○-I-80 from Exit 45 PA 478 to New Jersey State Line**
- I-80 from US 219 to New Jersey State Line
- **o I-81 from Maryland Line to New York Line**

- o I-83 Entire Length
- o I-84 Entire Length
- o I-95 Entire Length
- o I-99 Entire Length
- o I-176 Entire Length
- I-180 Entire Length
- o I-283 Entire Length
- o I-279 Entire Length
- o I-295 Entire Length
- o US 222 from US-30 to PA 737
- o PA 283 Entire Length
- o PA 309 from I-78 to PA 611
- **Our Solution Series Se**
- o I-376 from Exit 48 PA 151 to I-79
- o I-380 Entire Length
- o US 422 from US 222 to US 202
- **o I-476 Entire Length (Non-PA Turnpike)**
- o PA 581 Entire Length
- o I-676 Entire Length

Please update/activate all CMS boards (that apply) with ACTIVE Restriction information ASAP!

If you have questions or concerns, please contact the Statewide Traffic Management Center (STMC) at RA-PDSTMC@pa.gov or (717) 346-4400.

Thank you in advance!
(AH/BW)
UPDATE 1025HRS:
In response to Winter Storm Orlena , the Pennsylvania Department of Transportation requests your assistance in notifying the traveling public of the following restrictions in effect as of 02/01/2021 @ 1030HRS . All

Please see the following attached documents:

• Vehicle Restriction & Tier InfoGraphic (Updated 2021)

restrictions have been approved by PennDOT Area Command.

• 2020-2021 PennDOT Winter Weather CMS Messaging Guidance

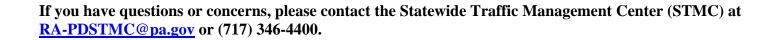
To view the most up-to-date PennDOT 511PA Restrictions Map, select the link provided – https://www.511pa.com/webmap_vehicle_restrict.aspx

- Highlighted information represents newly added restriction information
- o Strikethroughs represent restrictions that have been lifted/terminated
- Tier 1 No Empty CMV
 - o I-70 from PA Turnpike to Maryland State Line
 - I-80 from I-79 to I-99
 - o I-99 Entire Length
- Tier 3 No Empty & Doubles (Chains on Board Required)

- o I-80 from I-99 to I-81
- <mark>← I-81 Entire Length</mark>
- o I-81 from Maryland State Line to I-84
- o I-83 Entire Length
- o I-283 Entire Length
- Tier 4 ALL CMV Banned
 - o US 22 from I-78 to New Jersey State Line
 - o PA 33 Entire Length
 - I-78 Entire Length
 - o I-80 from I-81 to New Jersey State Line
 - I-81 from I-84 to New York
 - I-84 Entire Length
 - I-380 Entire Length
- 45 MPH w/ CMV Right Lane Only
 - o US 1 Entire Length
 - **o** US 15 from Maryland State Line to PA 581

 - o US 22/322 from I-81 to US 322 State College
 - \circ US 30 from US-15 to PA 23
 - o PA 33 Entire Length
 - o PA 63 Entire Length
 - **o I-76 Entire Length (Non-PA Turnpike)**
 - o I-70 from Maryland State Line to PA Turnpike (I-76)

- o I-78 Entire Length
- I-80 from Exit 45 PA 478 to New Jersey State Line
- **o I-81 from Maryland Line to New York Line**
- I-83 Entire Length
- I-84 Entire Length
- I-95 Entire Length
- o I-99 Entire Length
- I-180 Entire Length
- I-283 Entire Length
- o I-279 Entire Length
- I-295 Entire Length
- o US 222 from US-30 to PA 568/ PA 272
- o PA 283 Entire Length
- o PA 309 from I-78 to PA 611
- **Our Second Seco**
- o I-376 from Exit 48 PA 151 to I-79
- I-380 Entire Length
- o US 422 from US 222 to US 202
- I-476 Entire Length (Non-PA Turnpike)
- o PA 581 Entire Length
- o I-676 Entire Length



Thank you in advance!

(AH/BW)

UPDATE 1009HRS:

In response to Winter Storm **Orlena**, the Pennsylvania Department of Transportation requests your assistance in notifying the traveling public of the following restrictions in effect as of **02/01/2021** @ **1009HRS**. All restrictions have been approved by PennDOT Area Command.

Please see the following attached documents:

- Vehicle Restriction & Tier InfoGraphic (Updated 2021)
- 2020-2021 PennDOT Winter Weather CMS Messaging Guidance

To view the most up-to-date PennDOT 511PA Restrictions Map, select the link provided – https://www.511pa.com/webmap_vehicle_restrict.aspx

- Highlighted information represents newly added restriction information
- o Strikethroughs represent restrictions that have been lifted/terminated
- Tier 1 No Empty CMV
 - o I-70 from PA Turnpike to Maryland State Line
 - I-80 from I-79 to I-99

o I-99 Entire Length

- Tier 3 No Empty & Doubles (Chains on Board Required)
 - **I-80 from I-99 to I-81**
 - o I-81 Entire Length
 - **I-81 from**
 - o I-83 Entire Length
 - o I-283 Entire Length
- Tier 4 ALL CMV Banned
 - o US 22 from I-78 to New Jersey State Line
 - o PA 33 Entire Length
 - o I-78 Entire Length
 - $\circ\,$ I-80 from I-81 to New Jersey State Line
 - I-84 Entire Length
 - o I-380 Entire Length