Daily Weather Briefing

Tuesday, April 21, 2020



Outlook

Today: Mostly cloudy with showers early. Then, t'storms push from central to eastern PA during the afternoon. A few t'storms may contain severe wind/hail. Wind picks up through the day. Wind: West 15-20mph, Gusts 25-40mph Highs: Lower 40s NW to Lower 60s

<u>Tonight:</u> Partly to mostly cloudy. Near record cold. Still breezy. Snow showers north. Wind: NW 10-15mph, Gusts 20-30mph Lows: Middle 20s NW to Lower 30s SE

<u>Wednesday:</u> Mostly clear with increasing clouds late. Cool and breezy. Wind: West 15-20mph, Gusts 25-40mph Highs: Lower 40s NW to Middle 50s SE



Extended Outlook

Thursday: Overcast with rain pushing in through the day. **Highs: Upper 40s NW to Upper 50s SE**

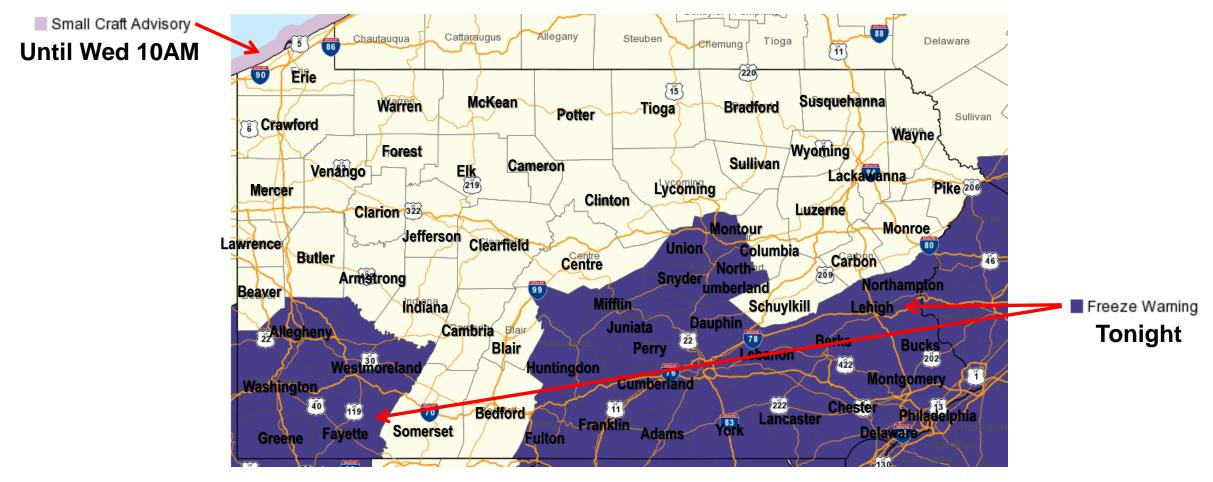
Friday: Mostly cloudy with early showers fading through the day. Highs: Lower 50s north to Lower 60s south

Saturday: Mostly cloudy with rain returning during the day. Highs: Middle 50s north to Near 60° south

Sunday: Mostly cloudy with continued showers. Highs: Near 50° NW to Lower 60s SE



Current Watches, Warnings, Advisories

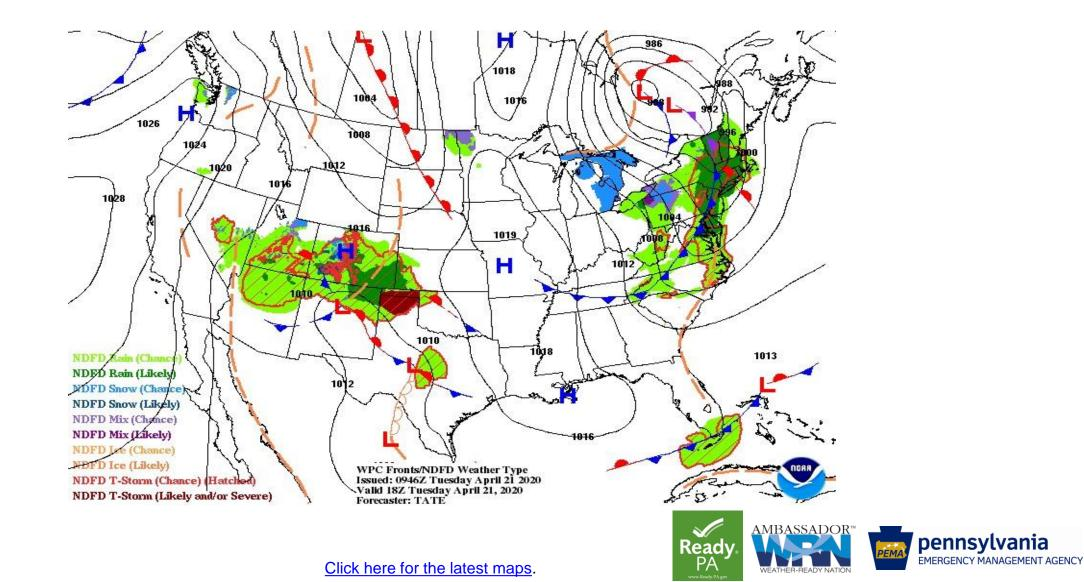


Graphic Created April 21st, 2020 7:30 AM EDT

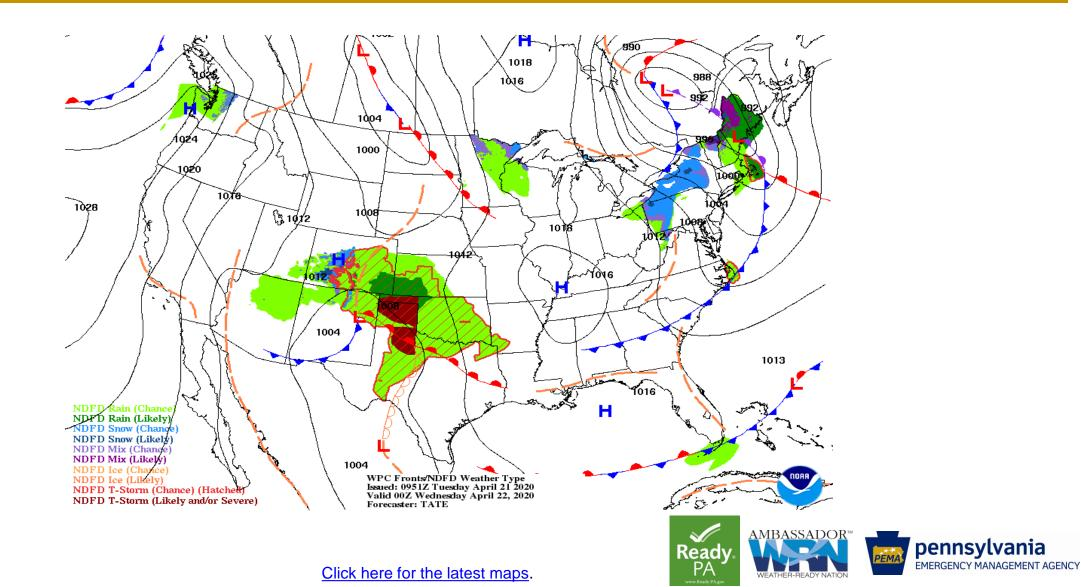
Click the image for a current view.



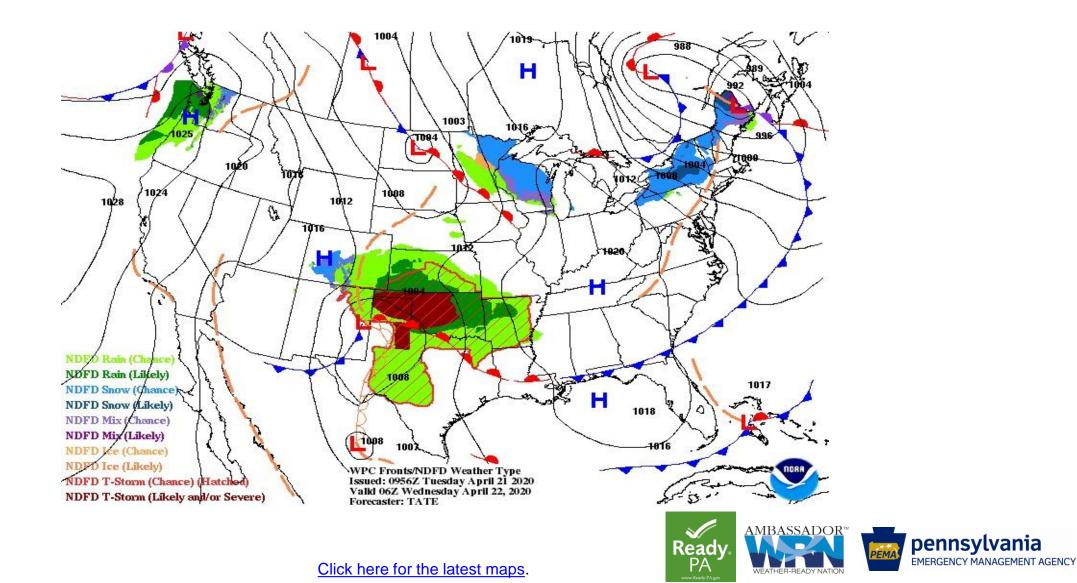
Today – 2PM Forecast Map



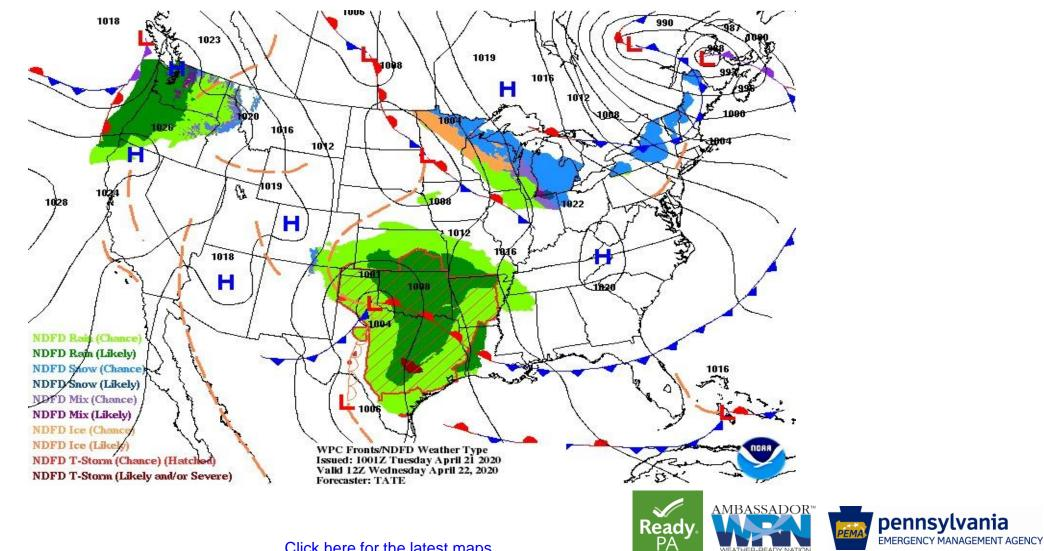
Today – 8PM Forecast Map



Tonight – 2AM Forecast Map

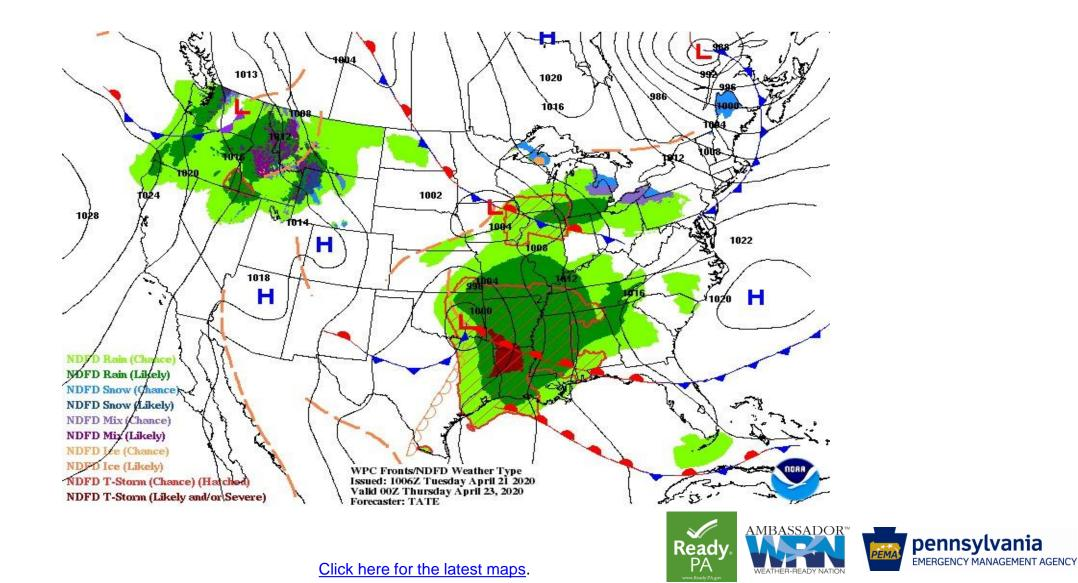


Tomorrow – 8AM Forecast Map

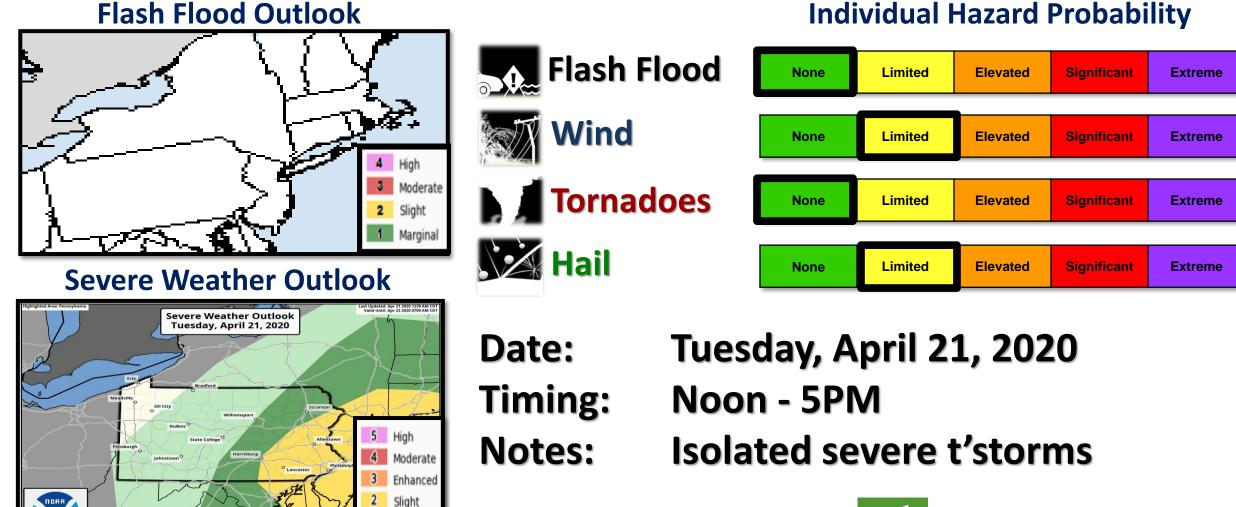


Click here for the latest maps.

Tomorrow – 8PM Forecast Map



Severe Weather Hazard Breakdown

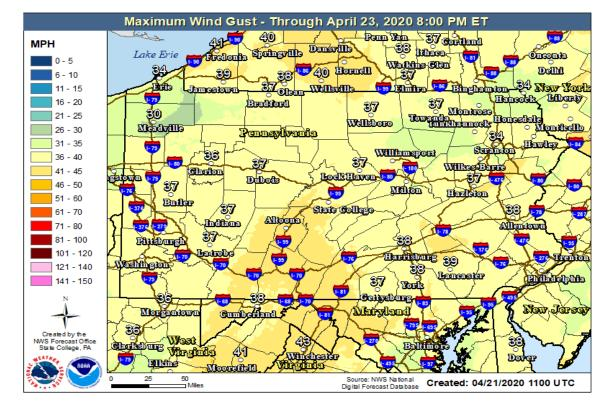


Marginal

Thunder



Wind Forecast Today

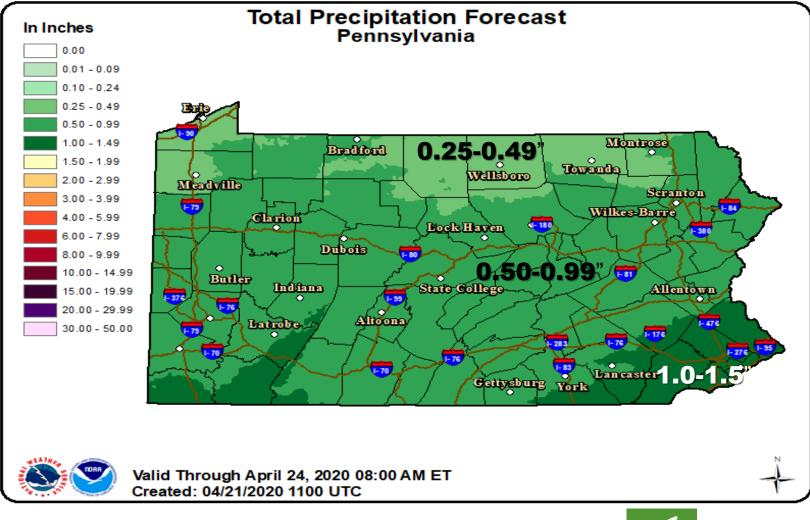


Wind: West 10-20mph Gust: 25-40mph

Click this link for current maps.



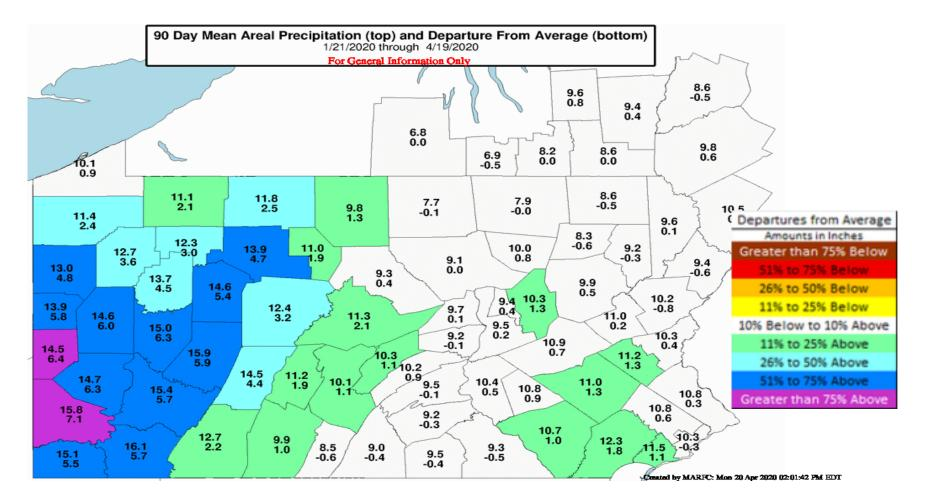
Rainfall Forecast Through 8AM Friday



Click the image for a current view.



Previous 90 Day Departures

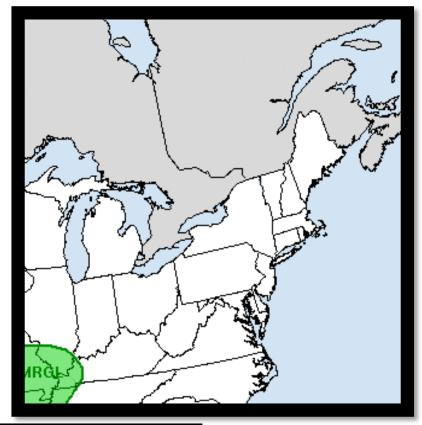




Click the image for a current view.

Flash Flood Risk

WEDNESDAY



Risk of rainfall exceeding flash flood guidance
within 25 miles of a pointHIGH: > 50%SLGT: 10%-20%MDT: 20%-50%MRGL: 5%-10%

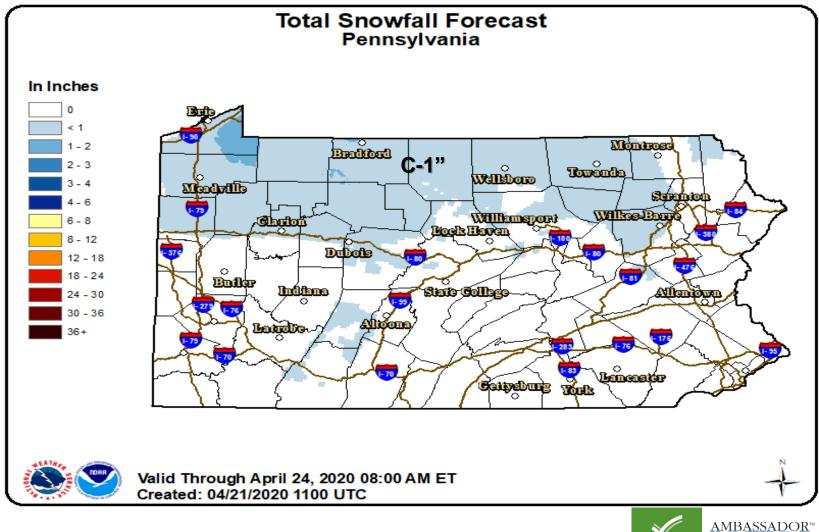
Click the here for a current view.

THURSDAY





Snowfall Forecast Through 8AM Friday



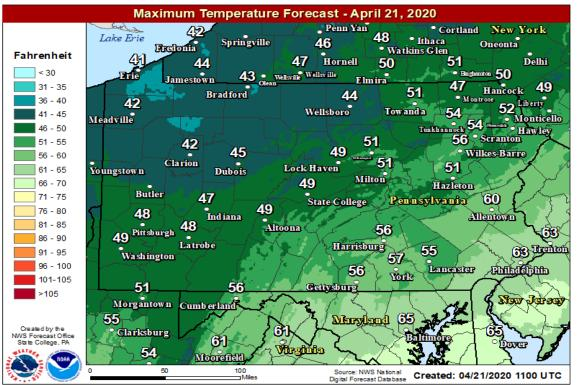
Click the image for a current view.



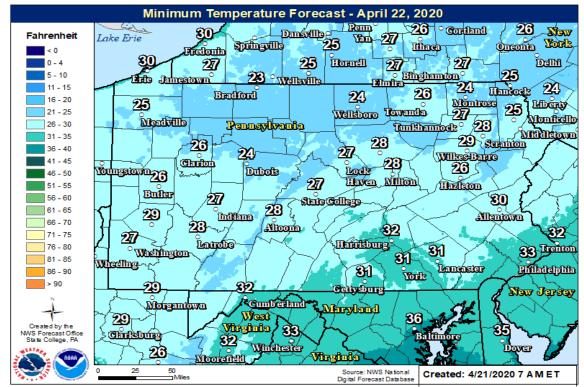
pennsylvania

EMERGENCY MANAGEMENT AGENCY

Temperature Forecast



High Today L40s-L60s



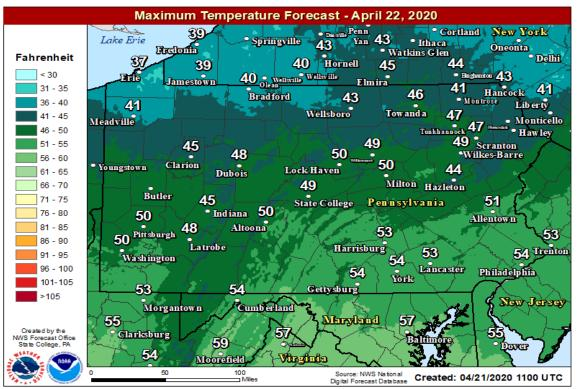
Low Tonight M20s-L30s





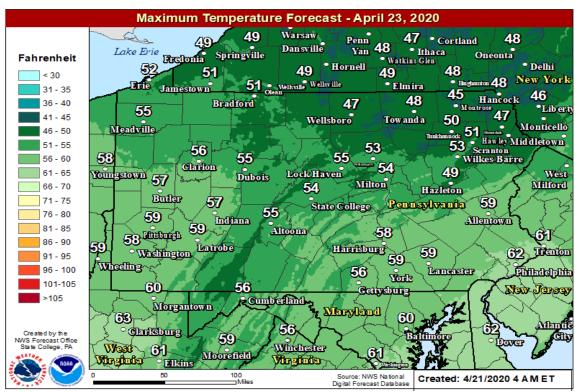
Click this link for current maps.

Temperature Forecast



High Wednesday L40s-M50s

Click this link for current maps.

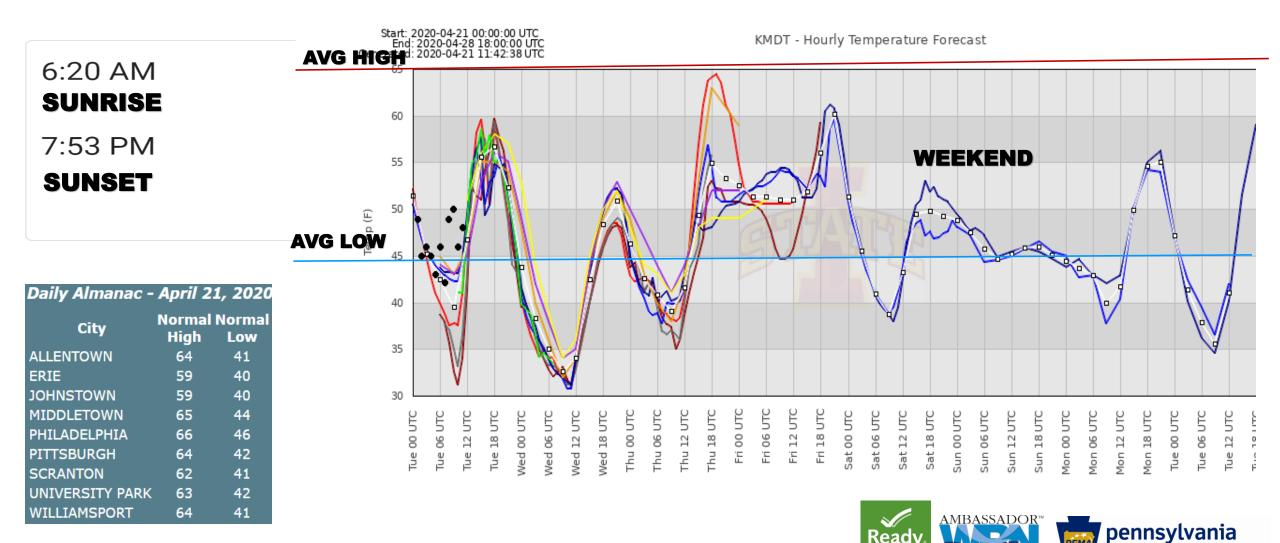


High Thursday U40s-U50s





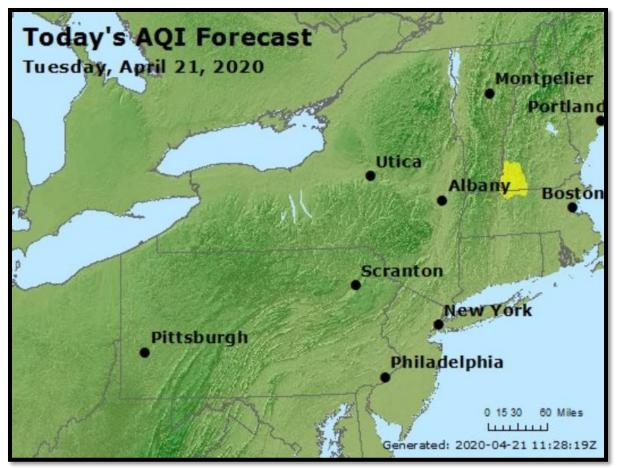
Averages and Outlook



PA

EMERGENCY MANAGEMENT AGENCY

Air Quality Today



Click the image for a current view.

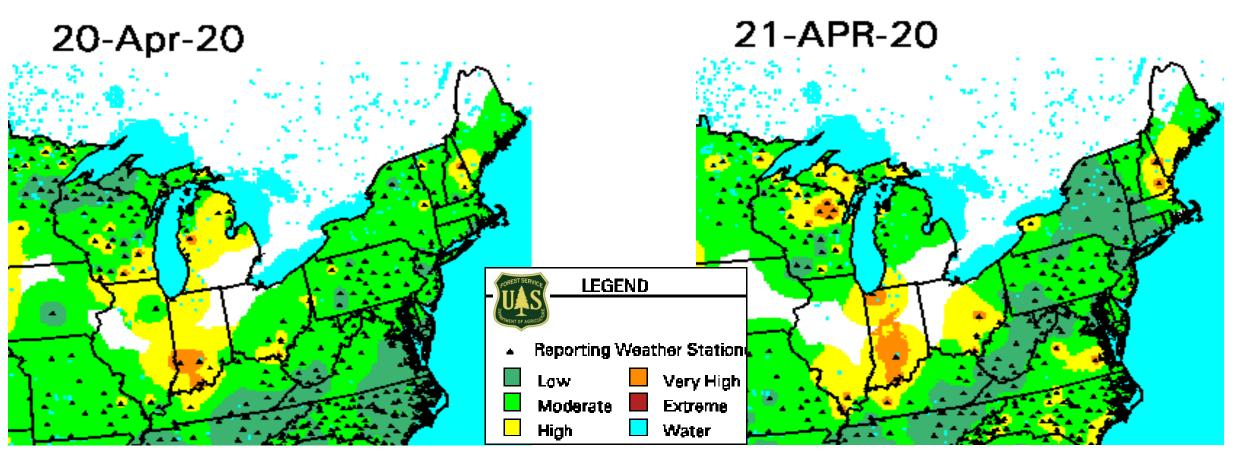
Air Quality Index Levels of Health Concern	Numerical Value	Meaning		
Good	0 to 50	Air quality is considered satisfactory, and air pollution poses little or no risk		
Moderate	51 to 100	Air quality is acceptable; however, for some pollutants there may be a moderate health concern for a very small number of people who are unusually sensitive to air pollution.		
Unhealthy for Sensitive Groups	101 to 150	Members of sensitive groups may experience health effects. The general public is not likely to be affected.		
Unhealthy	151 to 200	Everyone may begin to experience health effects; members of sensitive groups may experience more serious health effects.		
Very Unhealthy	201 to 300	Health warnings of emergency conditions. The entire population is more likely to be affected.		
Hazardous	301 to 500	Health alert: everyone may experience more serious health effects		







Fire Weather Outlooks



Past 24 Observed

Click the images for a current view.

Today's Forecast

<u>AMBASSADOR</u>**

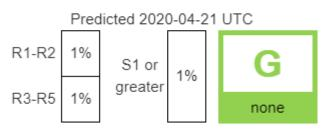
pennsylvania

EMERGENCY MANAGEMENT AGENCY

\$//

Read PA

Space Weather



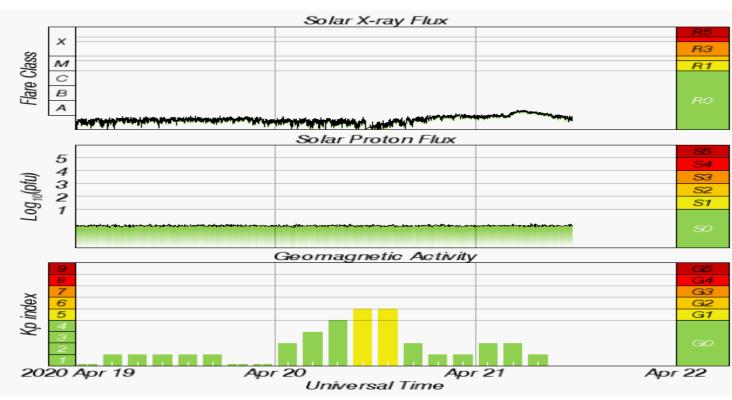




TOMORROW



DAY 3



Click here for latest info.



Weather Summary

Next 24 Hours

Severe: From noon through 5pm, isolated severe storms are possible for central and eastern PA. Damaging wind and hail are possible.

Wind: Strong west wind picks up after 11 am, with gusts 25-40mph.

	Impact Scale					
DAY	WED	THU	FRI	SAT	SUN	None
Weather & Hazards	None	Rain	AM Rain	Rain	Showers	Limited
Confidence	High	High	Medium	Medium	Medium	Moderate





ngi