Annual Report 2010

Lackawanna County Regional Planning Commission



Lackawanna County Commissioners

Corey D. O'Brien, Chairman Michael J. Washo A. J. Munchak

Lackawanna County Regional Planning Commission Board

Patrick Dempsey, Chairman John Pocius, Vice-Chairman Rosemary Broderick, Secretary Joseph Lorince, Treasurer Kathleen Graff Paul Wendolowski John Gigliotti Bruce Zero, Esq.

Lackawanna County Director of Planning & Economic Development

Harry D. Lindsay

Lackawanna County Planning Staff

Steve Pitoniak, Transportation Planning Manager Mary Liz Donato, Regional Planning Manager Stephen Solon, GIS Coordinator Jason Price, Transportation Planner Robert Ghighiarelli, Planning Technician Lorraine Weckel, Secretary/Receptionist



Table of Contents

Board & Staff Profiles
Land-Use Planning
Summary of Municipal Ordinances
Planning Regions4
Subdivision & Land Development Activity
Summary5
Region 1 - The Abingtons7
Region 2 - North Pocono8
Region 3 - Mid & Upper Valley9
Region 4 - City & Lower Valley10
Five-Year Review Analysis11
Municipal Ordinance Reviews
Bi-County Planning Projects
Transportation Planning
Environmental Planning
GIS & County Lines Publication
Letters of Support, Conferences & Workshops17
2010 Subdivision & Land Development Plans by Municipality



Department of Planning & Economic Development

Regional Planning Commission

2010 Planning Commission Board

Patrick Dempsey, Chairman Jefferson Twp., First appointed: 1969; Term expires: 2011

John Pocius, Vice-Chairman Scranton, First appointed: 2004; Term expired: 2009

Rosemary Broderick, Secretary South Abington Twp., First appointed: 2007; Term expires: 2012

John Segilia, Treasurer* Moosic, First appointed: 2004; Term expires: 2012

Bruce Zero, Esq. Moscow, First appointed: 2008; Term expires: 2011

John Gigliotti Carbondale, First appointed: 2008; Term expires: 2011

Joseph Lorince Dunmore, First appointed: 2007; Term expired: 2010

Kathleen Graff Waverly Twp., First appointed: 2007; Term expired: 2009

Paul Wendolowski Newton Twp., First appointed: 2007; Term expires: 2012

*The LCRPC extends deepest sympathy to the family of Mayor Seglia, who passed away in July 2010.

2010 Planning Department Staff

Steve Pitoniak, Transportation Planning Manager Penn State University Jessup, On staff since 1981

Mary Liz Donato, Regional Planning Manager East Stroudsburg University Madison Twp, On staff since 1987

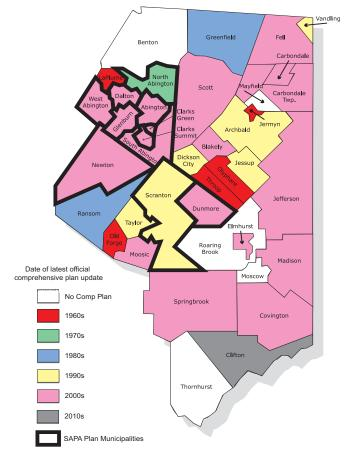
Stephen Solon, GIS Coordinator Riverside HS, Lackawanna Career Tech Center Dunmore, On staff since 1982

Jason Price, Transportation Planner Pace University, Binghamton University Scranton, On staff since Dec 2009

Rob Ghigiarelli, Planning Technician Rutgers University Old Forge, On staff since 2005, also 1998-2003

Lorraine Weckel, Secretary/Receptionist Carbondale Sacred Heart HS Scranton, On staff since Nov 2009

Municipal Comprehensive Plans Adopted



Act 247 (Municipalities Planning Code) & Land-Use Planning in Pennsylvania

In Pennsylvania, the power and responsibility to plan for land-use and its regulation lies exclusively with local government, including counties. However, city, borough, and township regulations act as a "repeal protanto" of any county regulations. In other words, a local municipal ordinance negates a county ordinance within the jurisdiction of the municipality.

Comprehensive Plans

A comprehensive plan is a general policy guide for the physical development of a county, region, or municipality. Article III of Act 247 mandates that every county develop a comprehensive plan and review and update same every ten years.

County Comprehensive Plan

The Lackawanna and Luzerne County Commissioners, in conjunction with both county planning departments, are in the process of developing and implementing a Bi-County Comprehensive Plan and Long-Range Transportation Plan. A Hazard Mitigation Plan was completed by both counties

and adopted in 2009. The projects are funded by state and local monies. McCormick-Taylor of Philadephia is the consultant heading the projects, which began in 2007. The consultant team also consists of Borton-Lawson of Wilkes-Barre, Ceco Associates of Scranton, and Vision Planning of Columbia, Maryland. See Pages 13 and 14 for additional information on the bi-county plans.

Local and Regional Comprehensive Plans

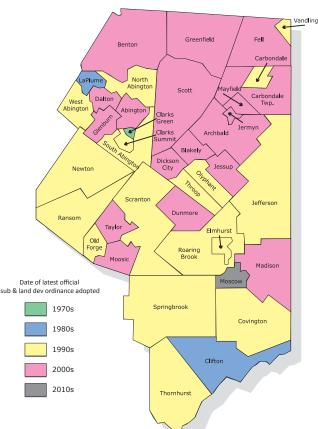
Thirty-five (35) of the county's 40 municipalities have developed comprehensive plans. The most recent comprehensive plan was adopted by Clifton Township in May 2010 - a regional plan developed with neighboring Lehigh Township in Wayne County.

Scranton-Abingtons Planning Association

Eleven (11) county municipalities are members of the Scranton-Abingtons Planning Association (SAPA). Together, these municipalities comprise 50% of the county's population and 20% of the land area. The SAPA Regional Comprehensive Plan was finalized in 2009. As of December 31, 2010, the plan had been adopted by nine (9) of the eleven participating municipalities. The City of Scranton and North Abington Township voted to reject the plan. Efforts are still being made for Scranton to reconsider its rejection.

Municipal Subdivision & Land Development Ordinances Adopted

(Adoption of latest comprehensive revision; subsequent amendments not included.)



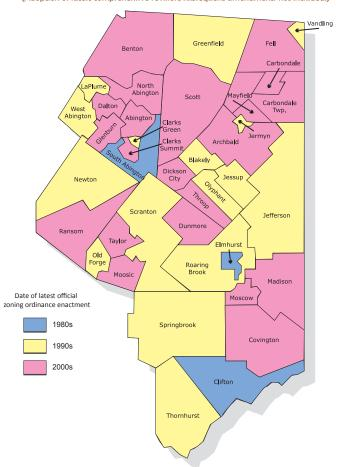
Subdivision and Land Development

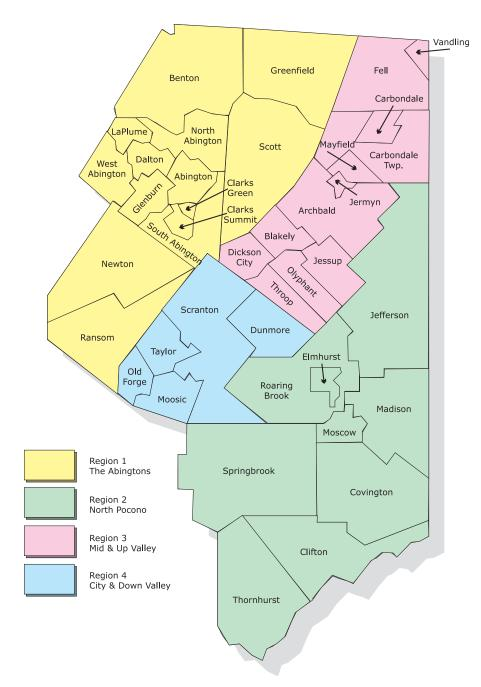
A subdivision and land development ordinance is a law requiring the review and approval of plot and site plans, and specifying criteria on how to develop land. Subdivisions entail the creation, re-location, or removal of property lines and the development of new roads and infrastructure, such as sewer, water, and other utility lines and facilities. Land developments involve the construction of multi-family dwellings; commercial, professional, or industrial facilities; schools; and other public buildings and community facilities, such as hospitals, fire stations, and government buildings. Article V of Act 247 governs the implementation of subdivision and land development ordinances in the Commonwealth. There is no county subdivision and land development ordinance. All forty (40) of the county's municipalities have local subdivision and land development ordinances in effect.

Zoning

Zoning is a method to regulate the use of land and structures, designed to protect health, safety, and welfare and to guide growth. Article VI of Act 247 governs the implementation of zoning ordinances in the Commonwealth. There is no county zoning ordinance. All forty (40) of the county's municipalities have local zoning ordinances in effect.

Municipal Zoning Ordinances Adopted (Adoption of latest comprehensive revision: subsequent amendments not included.)





The LCRPC has designated four planning regions within the county for the analysis of subdivision and land development activity. These regions are based on socio-economic and physical-landscape similarities.

Region 1 (The Abingtons)

Municipalities: 14 School Districts: 2.5

2009 Est. Population: 34,774

Square Miles: 156

Region 2 (North Pocono)

Municipalities: 9 School Districts: 1

2009 Est. Population: 18,055

Square Miles: 179.2

Region 3 (Mid & Up Valley)

Municipalities: 12 School Districts: 4.5

2009 Est. Population: 49,708

Square Miles: 79.6

Region 4 (City & Down Valley)

Municipalities: 5 School Districts: 4

2009 Est. Population: 106,264

Square Miles: 49.4

Development Summary

Lackawanna COUNTY LINE

Total Reviews	151
Lots Subdivided/Developed	386
Acres Subdivided/Developed	3,681
New Roads	2.35 miles
Review Fees	\$16,908

Article V of Act 247 mandates that all proposed subdivisions and land developments be reviewed by county planning agencies for comments and concerns at least 30 days prior to any municipality taking official action thereon.

During 2010, the LCRPC reviewed 151 submittals, 3 less than 2009. Lots plotted or proposed for development numbered 386; nonresidential buildings created 693,403 square feet of new floor area; and 3,681 acres were affected.

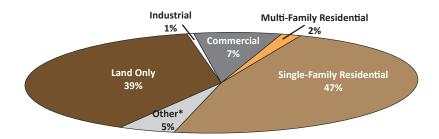
A breakdown by Planning Region showed that Regions 1 & 3, the Abingtons & the Up/Mid Valley, each accounted for 30% of the lots/units created, while Region 1, the Abingtons, accounted for 64% of the acreage affected.

Of the 151 submittals, 116 were minor subdivisions (less than 5 lots), 5 major subdivisions, and 30 land developments. The following municipalities had no submissions: Clarks Green, Dalton, Elmhurst, LaPlume, Mayfield, North Abington and West Abington.

Single-family residential development accounted for 47% of the total lots/units respectively, while land-only subdivisions accounted for 34% of the acreage. On the opposite end, industrial development accounted for only 1% of the lots and industrial and multi-family residential developments, <1% of the acreage.

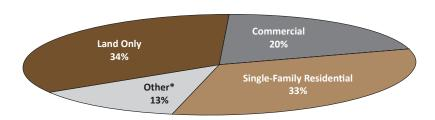
The largest developments in the county proposed in 2010 were Schoolside Estates Phase 2 (Throop), 62 residential lots and Moosic Lakes Subdivision (Jefferson Twp), 13 residential lots.

*Other development types include institutional, educational, public municipal & non-municipal, religious, and public services & utilities.



Development by Lots/Units

	Lots/Units	Percent
Single-Family Residential	183	47%
Multi-Family Residential	6	2%
Commercial/Office	28	7%
Industrial	2	1%
Land Only	149	39%
Other*	18	5%
	386	100%

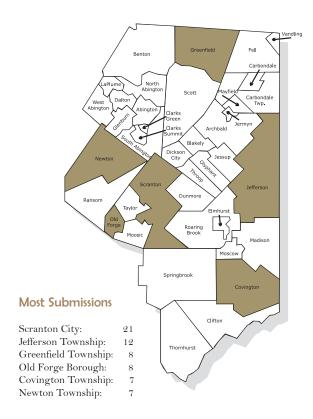


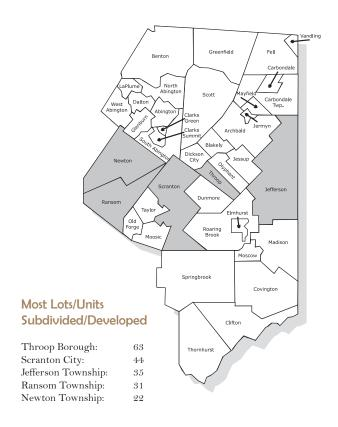
Development by Acres

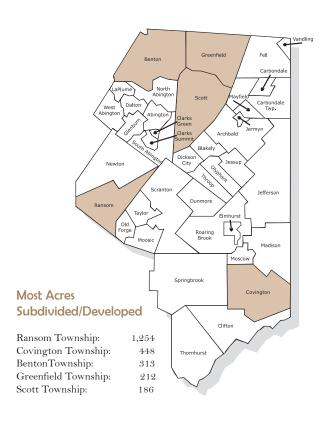
	Acres	Percent
Single-Family Residential	1223	33%
Multi-Family Residential	2	0%
Commercial/Office	730	20%
Industrial	2	0%
Land Only	1254	34%
Other*	470	13%
	3.681	100%

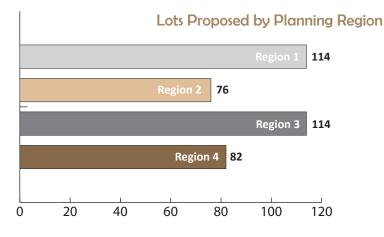


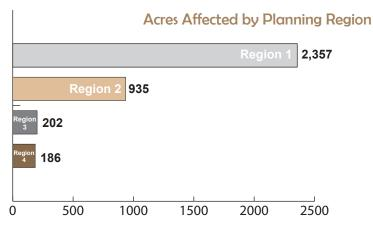
Development Summary







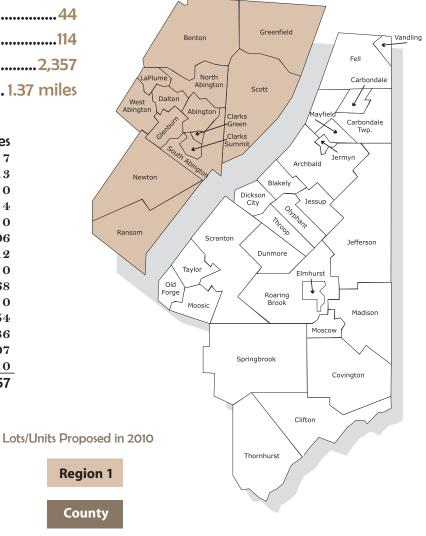


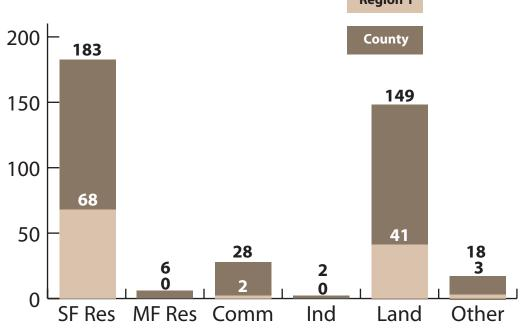


Region 1 - The Abingtons GREENFIELD TWP. MUNICIPAL BLDG. VOL. FIRE CO.

Total Reviews	44
Lots Subdivided/Developed	114
Acres Subdivided/Developed	2,357
New Roads	1.37 miles

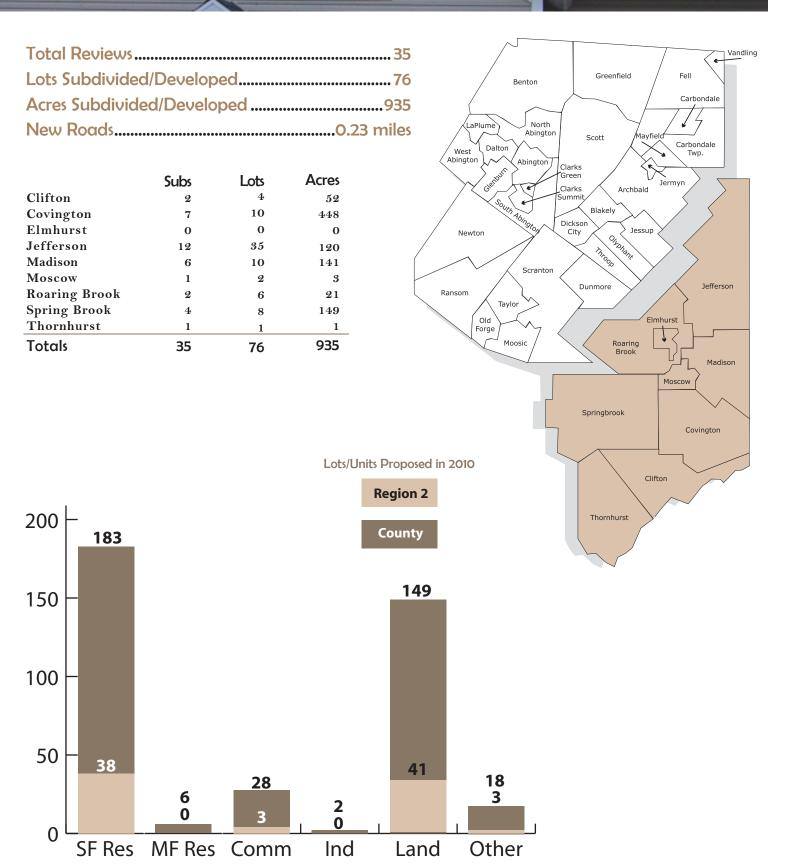
	Subs	Lots	Acres
Abington	3	7	7
Benton	3	7	313
Clarks Green	0	0	0
Clarks Summit	6	6	4
Dalton	0	0	0
Glenburn	2	4	106
Greenfield	8	16	212
LaPlume	0	0	0
Newton	7	22	168
North Abington	0	0	0
Ransom	5	31	1,254
Scott	6	13	186
South Abington	4	8	107
West Abington	0	0	0
Totals	44	114	2,357







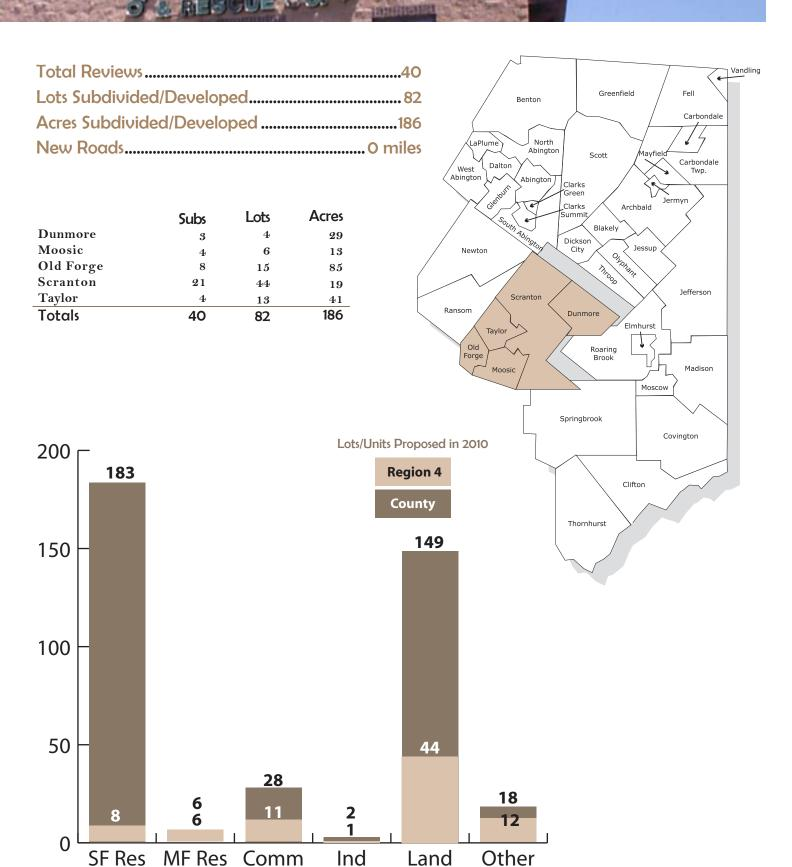
Region 2 - North Pocono



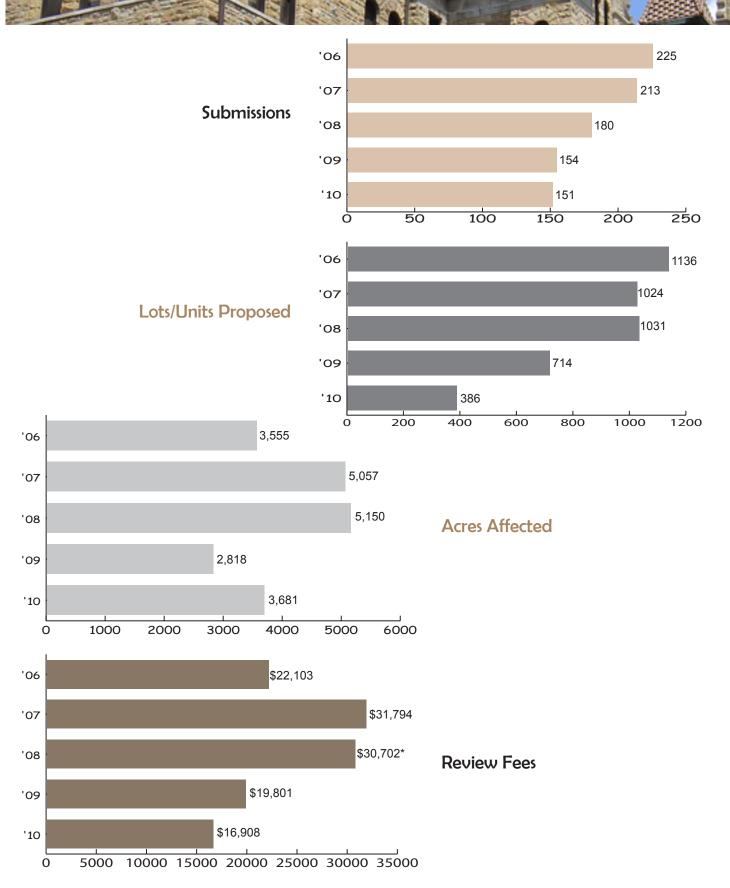
Region 3 - Mid & Upper Valley VALLEY VIEW

Vandling Total Reviews......32 Fell Lots Subdivided/Developed114 Greenfield Carbondale Benton Acres Subdivided/Developed......202 Carbondale North Abinaton Scott West Abington Dalton Abington Acres Subs Lots Archbald Archbald 6 Blakely 4 3 Dickson City 5 Jessup Carbondale City 6 10 6 Carbondale Twp 1 2 2 Newton **Dickson City** 10 **55** Fell 2 5 3 Scranton Jefferson Jermyn 1 <1 Dunmore Ransom Jessup 5 7 28 Taylor Mayfield 0 0 0 Old Forge Olyphant 3 4 4 Roaring Brook Throop 2 Moosic 63 **58** Madison Vandling 41 Moscow **Totals** 32 114 202 Springbrook Covington Clifton Lots/Units Proposed in 2010 Thornhurst **Region 3** 200 183 County 149 150 100 69 50 18 31 28 6 2 1 0 MF Res Other SF Res Comm Ind Land

Region 4 - City & Down Valley

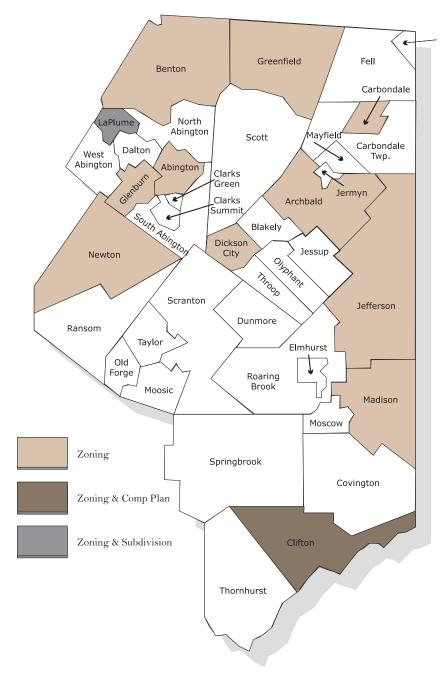


Five-Year Review Analysis



^{*}The LCRPC implemented an increase in review fees on June 1, 2008.

City of City of Carbona Carbona Carbona Carbona City of City of City of City of City of City of Carbona Carbon



ZONING ORDINANCES

Clifton: amendment (Jan)
Dickson City: amendment (Jan)
Newton: amendment (Feb)
Greenfield: amendment (Mar)
Abington: amendment (Mar)
Archbald: amendment (Apr)
Jefferson: new ordinance (Jun)
Glenburn: amendment (Jul)
Madison: amendment (Jul)
Dickson City: amendment (Jul)
LaPlume: amendment (Jul)

Carbondale City: amendment (Nov)

Benton: amendment (Nov)

SUBDIVISION/LD ORDINANCE

LaPlume: amendment (Jul)

COMPREHENSIVE PLAN

Clifton: new regional plan (Apr)

The Municipalities Planning Code (Act 247) mandates that municipalities submit any proposed comprehensive plan or land-use ordinance, including any amendments, to the county planning agency prior to the municipality holding a public hearing thereon.

The county planning agency has 45 days to review and comment on initial ordinances or comprehensive replacements, 30 days to review and comment on amendments.

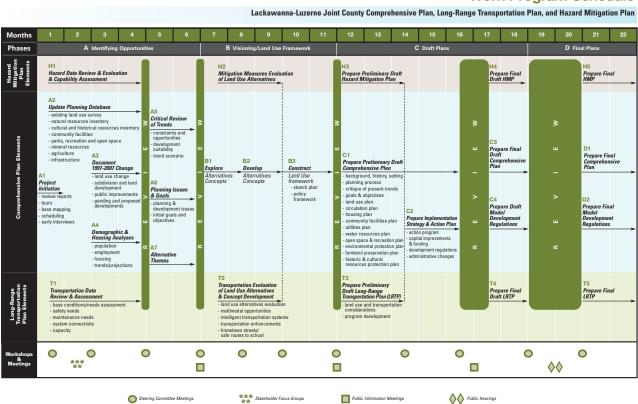
Within 30 days of enactment of any comprehensive

plan or land-use ordinance, including amendments, the municipality must forward a certified copy of said plan, ordinance, or amendment to the county planning agency for public record.

The MPC also mandates that county planning agencies offer mediation options to any municipality that believes its citizens will experience harm as a result of an ordinance or development plan in a contiguous municipality, if the contiguous municipality agrees.

Bi-County Planning Projects

Work Program Schedule





BI-COUNTY COMPREHEN-SIVE PLAN & LONG RANGE TRANSPORTATION PLAN

A first draft of the Comprehensive Land Use and Long Range Transportation Plan has been completed by the Consultant Team and submitted to the two county planning commissions for review

and comment. The planning commissions met to coordinate their comments which have been sent back to McCormick Taylor to be integrated into the plan. A meeting of the team will be held in early 2011 to review the "Lackawanna-Luzerne Regional Plan" before it is submitted to the county commissioners of both counties and the communities for comment in the spring of 2011. The schedule is to have the document adopted by the Lackawanna-Luzerne Transportation Study, the Metropolitan Planning Organization, for the two county area by June (the Long Range Transportation Plan only) with the remainder of the document to be adopted by the Lackawanna and Luzerne County Commissioners by mid-summer.

BI-COUNTY HAZARD MITIGATION PLAN

The Bi-County Hazard Mitigation Plan was the first of the three-part bi-county planning effort be completed.

The HAZMIT plan was adopted by the county commissioners of both Lackawanna and Luzerne counties in December 2009. As of December, 31, 2010, the plan had been adopted by thirty-seven (37) of the Lackawanna County's 40 municipalities.



HIGHWAYS

Unified Planning Work Program - The LCRPC has an on-going contract with the Pennsylvania Department of Transportation to conduct a planning program for highway, bridge and transit related projects in Lackawanna County. There are a number of different emphasis areas that the Department of Transportation requires to be studied each year, including short and long term highway and transit system planning, transportation network monitoring, transportation systems management and coordination of land use and transportation planning. In state fiscal year 2010/2011 the LCRPC received funding in the amount of \$182,075 from the Federal Highway Administration, \$29,610 from the Pennsylvania Department of Transportation and \$54,802 from the Federal Transit Administration to complete these tasks. In 2011/2012 these amounts remain the same; however the Department is requesting that each MPO conduct a detailed assessment/inventory of local transportation assets and will provide an additional \$47,000 in Federal and \$11,750 in state funds to undertake this multi-year task.

Transportation Improvement Program - Pennsylvania Transportation Planning is outlined in a Twelve Year Transportation Improvement Program (TIP) which is reviewed and updated every two years. The list is prepared by the Metropolitan Planning Organizations (MPO) and Rural Planning Organizations (RPO) in the state and combined into a statewide funding document. Lackawanna County, along with Luzerne County, forms the Lackawanna/Luzerne Transportation Study (LLTS) MPO. The current TIP first four years was recently updated and includes numerous bridge rehabilitation/reconstruction projects, signal system upgrades and roadway improvements without adding any new projects that were not on the previous program due to funding constraints.

Highway Planning - The LCRPC sub-contracts with a consultant to take traffic volume and traffic classification

counts at a number of locations in Lackawanna County as part of numerous transportation planning activities. Most counts are done on a three-year cycle with some being taken annually on higher volume roadways. This information is available through the LCRPC offices.

LONG RANGE TRANSPORTATION PLAN

As part of Lackawanna and Luzerne County's preparation of a Comprehensive Land Use, Long Range Transportation and Hazard Mitigation Plan, the update of the 2003-2025 Long Range Transportation Plan for the Lackawanna-Luzerne Transportation Study is nearing completion. A 1st draft of the document was reviewed by both counties and has been returned to the consultants for revision. This is the first bi-county, three planning emphasis area plan ever undertaken in the Commonwealth and could become a model for the remainder of the Commonwealth. The plan will cover all transportation modes including vehicular, pedestrian, air and rail transportation in both counties and has received funding from the Pennsylvania Department of Transportation, Pennsylvania Emergency Management Agency, the Pennsylvania Department of Economic and Community Development and the Pennsylvania Department of Conservation and Natural Resources.

RAIL

Scranton to New York City Passenger Rail - Lackawanna County, in conjunction with Monroe County in Pennsylvania and Morris, Sussex and Warren Counties in New Jersey has over the past twenty-five years worked toward the resumption of rail passenger service to New York City. The first segment of the line from Andover Township in Sussex County to Port Morris in Morris County is now under construction as an extension of the existing New Jersey Transit service. This seven mile portion of the line represents ¼ of the total Lackawanna Cut-off segment.

Environmental Planning

FARMLAND PRESERVATION

The LCRPC continued to support the Farmland Preservation Program in 2010 with printing and legal ad costs.

Regional Planning Manager, Mary Liz Donato, continues to serve as Chairman of

the five-member Farmland Preservation Board.

No. of Farms with Ag Easements: 47
Total Acres Protected by Easements: 3,945
Average Size of Protected Farm: 84 acres
Average Cost/Acre for Easement Purchase: \$1,725

Total Purchase Price for Ag Easements

in Lackawanna County as of December 2010: \$6,805,052



LACKAWANNA ENVIRONMENTAL & OUTDOOR RECREATION (LECOR) PARTNERSHIP

In the spring of 2009, the county commissioners awarded \$564,500 in competitive grants to 19 local communities and agencies to help fund 20 open space and recreation projects totaling over \$4.6 million. In 2010, the Lackawanna River Corridor Association was also awarded a LECOR grant in the amount of \$30,000 to help fund a watershed assessment plan. The LECOR monies are taken from the county's Landfill Trust Fund, and as of December 2010, \$280,245 of the \$564,500 have been reimbursed to the recipients. Mary Liz Donato serves as project coordinator.

Funding LECOR Applications 2009

G#	Applicant	Project Location/Title	LECOR Grant	Adv. Pymt Request	Amount Paid	Date Submitted for Pymt	Reimbursment Request	Amount Paid	Date Submitted for Pymt	Amount Remaining
1	Aylesworth Creek Res. Park Auth	Pocket Park - Archbald	\$45,000				\$45,000	\$40,500	02/05/10	\$4,500
		Pocket Park - Archbald					\$4,500	\$4,500	06/04/10	\$0
2	Olyphant Borough	Condella Park Little League Field	\$45,000				\$45,000	\$40,500	09/30/09	\$4,500
		Condella Park Little League Field					\$4,500	\$4,500	02/04/10	\$0
3	South Abington Township	South Abington Park H-A Restroom	\$42,000							\$42,000
4	Greenfield Township	Slebodnik Sports Complex Rehabilitation	\$13,000							\$13,000
5	St. Anthony's Mem Park - Dunmore	Restroom Rehabilitation	\$12,500							\$12,500
6	Leadership Lackawanna	Cancer Survivor Park Revitalization	\$9,000				\$8,784.73	\$8,784.73	06/11/10	\$0
7	Moosic Borough	Borough Park Improvements	\$9,000				\$9,000	\$9,000	01/06/10	\$0
8	Dalton Borough	Streamside & Platt Parks Improvements	\$7,000							\$7,000
9	Clarks Green Borough	Abington Area Community Park Improvements	\$45,000	\$4,500	\$4,500	10/19/09				\$40,500
	_	Abington Area Community Park Improvements					\$36,000	\$36,000	02/16/10	\$4,500
		Abington Area Community Park Improvements								
10	Covington Township	Moffat Estate Pavilion	\$45,000				\$45,000	\$45,000	11/18/09	\$0
11	Throop Borough	Throop Recreation Complex Phase I	\$45,000							\$45,000
12	Abington Township	Abington Township Rec Area Improvements	\$25,000							\$25,000
18	City of Scranton	Billy Barrett Park Rehabilitation	\$22,500				\$22,500	\$20,250	07/16/10	\$ 2,250
		Billy Barrett Park Rehabilitation					\$2,250	\$2,250	08/16/10	\$0
19	City of Scranton	Connors Park Improvements	\$22,500				\$22,500	\$20,250	09/30/09	\$ 2,250
		Connors Park Improvements					\$2,250	\$2,250	07/16/10	\$0
20	City of Carbondale	Park Rehabilitation Program	\$30,000							\$30,000
13	Countryside Conservancy	Countryside Trails-Glenburn/LaPlume/N Abgtn	\$37,000	\$3,700	\$3,700	08/03/09				\$33,300
		Countryside Trails-Glenburn/LaPlume/N Abgtn								·
14	The Nature Conservancy	Moosic Mountain Preserve Parcel A-Jeff Twp	\$45,000				\$45,000	\$40,500	02/16/10	\$4,500
		Moosic Mountain Preserve Parcel A-Jeff Twp								
15	Ransom Township	Ransom Twp Recreation Area Master Site Plan	\$10,000							\$10,000
16	Thornhurst Township	Riverfront Park Master Site Plan	\$10,000							\$10,000
17	Lackawanna Heritage Valley Auth	Greenway S, Heritage Trail FS, CNJ Trail MSP	\$45,000							\$45,000
21	Lackawanna River Corridor Assoc.	Watershed Assessment Plan	\$30,000	\$3,000	\$3,000	03/01/10	\$5,960	\$5,960	10/20/10	\$21,040
		Watershed Assessment Plan								
			\$594,500		\$11,200			\$280,244.73		\$303,055.27

GEOGRAPHIC INFORMATION SYSTEMS

The planning commission maintains GIS data for the county. In addition to parcel data, layer information include the following:


- •State Senatorial and House District boundaries
- •US Congressional District boundaries
- •Voting Wards and District boundaries
- •School District boundaries
- •Municipal boundaries
- •Hydrology (water bodies and water courses)
- •Soils
- •Building footprints
- •Land-Use Classifications
- •Street data (names and centerlines)
- •100-year Flood plain areas (non-layer)
- •Topography (non-layer)
- •Zoning (20 municipalities)
- •Aerial photograhy (2002, 2005, 2008 flyovers)

GIS Coordinator, Steve Solon, developed and processed several requests for GIS data. 2010 revenues generated from these requests totaled \$10,900.

A Webviewer for internal county and public use has been developed using the software MapJazz. Parcels, addresses, and property owners can be searched and located and various GIS layers can be viewed and printed. The Webviewer for public use is available on the terminals in the Gateway Center on the first floor of the Jefferson Annex building.

COUNTY LINES

Due to an excess number of 2009 County Lines, a 2010 edition was not published. Publication of the popular, 127-page reference book will resume in 2011.



Letters of Support, Conferences, & Workshops

LETTERS OF SUPPORT

The LCRPC issued the following letters of support during 2010:

- PA Environmental Council, Rural Business Enterprise Grant for the Pocono Forest and Water Conservation Landscape.
- •<u>Dickson City Borough</u>, USDA Rural Development Grant for renovations to the Dickson City Civic Center.
- •<u>Covington Township</u>, DCNR grant for development of a Moffat Estate playground.
- •<u>City of Scranton</u>, DCNR grant for the rehabilitation of Fellows Park.
- •<u>Lackawanna Heritage Valley Authority</u>, DCNR grant for the Lackawanna River Heritage Trail signage and Trail Guidebook
- •Clarks Summit-South Abington Joint Sewer Authority, grant for the upgrading of the wastewater conveyance and treatment facilities.
- •<u>Lower Lackawanna Valley Sanitary Authority</u>, USDA Rural Development grant for improvements to the wastewater facilities.
- •<u>Taylor Borough</u>, US EPA Brownfields Grant for the Taylor Colliery Redevelopment project.
- •<u>Abington Area Joint Recreation Board</u>, DCNR grant for improvements to the Abington Area Community Park.
- •<u>Scranton Sewer Authority</u>, PENNVEST grant for upgrades to the sewage treatment plant.
- •<u>Old Forge Borough</u>, Growing Greener Grant for revegetation of the Lackawanna River bank.
- •<u>Blakely Borough</u>, DCED Local Share Gaming Grant for construction of an EMA building and storage center for police and DPW equipment.
- •Old Forge Borough, DCED Local Share Gaming Grant for improvements to the Old Forge Community Park.
- •<u>Dickson City Borough</u>, DCED Local Share Gaming Grant for renovations to the Dickson City Civic Center.
- •<u>Dickson City Borough</u>, DCED Local Share Gaming Grant for improvements to VFW Park.
- •<u>Taylor Borough</u>, DCED Local Share Gaming Grant for an extension of the West Taylor Street storm sewer project.
- •Carbondale Technology Transfer Center, DCED Local Share Gaming Grant for renovations and "green" improvements to the Clifford of Vermont building for an incubator facility.

Amercian Planning Association - PA Chapter 2010 Annual Conference, Lancaster Marriott at Penn Square

Steve Pitoniak attended the 2010 APA-PA conference. The Central Section of APA-PA hosted the 2010 event on October 3-5, which drew 400+ planners from across the state to the City of Lancaster.

Amercian Planning Association - PA Chapter 2011 Annual Conference, Hilton Scranton & Conference Center

The Northeast Section of APA-PA will be hosting the 2011 conference from October 16-18. Harry Lindsay, Steve Pitoniak, and Mary Liz Donato are all serving on the Planning Committee, which has been meeting monthly since July for conference preparations. Harry is serving on the Fundraising subcommittee; Steve is serving on the Programs subcommittee; and Mary Liz is serving on the Scholarship/Basket Raffle subcommittee.

PennDOT Planning Partners Annual Meeting Grantsville

Steve Pitoniak and Jason Price attended the annual Planning Partners meeting in October, which covered numerous transportation planning issues.

Transportation/PennDOT Workshops Various Locations

Steve Pitoniak and Jason Price attended several workshops on transporation-related issues throughout the year.

Lackawanna County Open Space Advisory Committee

Mary Liz Donato attended several meetings of the open space advisory committee, which prepared a Needs Assessemnt for the development and funding of an open space program in the county. A ballot measure survey conducted by a public opinion research and strategy firm in August 2010 revealed that 63% of likely voters in Lackawanna County supported a \$30 million bond measure for funding the program.

PA Land Choices for Secondary Social Studies Teachers Act 48 Credits Course

Mary Liz Donato was one of several instructors for this one-day course sponsored by the Lackawanna Heritage Valley Authority. The course, developed by PA DCNR that familiarizes high-school teachers about land-use issues in the Commonwealth, was conducted on October 5 at the Scranton Cultural Center. It drew over 40 teachers from across northeastern Pennsylvania.

Airport Hazard Zoning Ordinance Workshop

Steve Pitoniak attended a workshop on the action plan for implementing state-mandated local airport hazard zoning ordinances. The workshop, sponsored by PENNDOT, was held on August 4. Several county municipalities are within the Approach and Conical Zones of the Wilkes-Barre/Scranton International Airport, Seamans Field, and Spring Hill Airport.

Municipality	Sub/Dev Name	Development Type	Lots/Units	Acreage	New Roads (I
Abington					
Lands	of Hennemuth	Single-Family Residential	2	2.59	0
Lands	of Pease & Onofrey	Land Only	3	2.91	0
Lands	of Piazza	Single-Family Residential	2	1.48	0
Municipality 1	Totals:		7	6.98	0
Archbald					
Augelli	/Clarke Subdivision	Land Only	2	0.39	0
Lands	of Barcarola	Land Only	2	0.41	0
Rock B	Sottom Excavating	Commercial/Office	2	1.31	0
Municipality 1	Totals:		6	2.11	0
Benton					
	of Chilewski	Land Only	2	133	
	of Chilewski II	Land Only	3	90	
	of Wright	Land Only	2	90	0
Municipality 1	Totals:		7	313	0
Blakely		0			
	of Angeloni	Single-Family Residential	2	0.47	
	of Marino	Land Only	1	0.42	
	yn Lands	Land Only	1	0.21	
	ini-Market	Commercial/Office	1	1.5	
Municipality 1	Totals:		5	2.6	0
Carbondale	a altri (III. NA) arta II. Timinat	Cinala Family Davidantial	2	2.05	
	ealty/K. Wigfall Trust	Single-Family Residential	2	3.65	
	of Marino Realty Inc.	Land Only	2	0.06	
	of Mazza	Land Only	2	0.17	
	so Land Development	Commercial/Office	1	0.32	
	r Plaza - Final Plan	Commercial/Office	1	1.56	
	r Add-on Lot	Land Only	2	0.11	
Municipality 1			10	5.87	0
Carbondale 1	of Carrier Coal Enterprises	Land Only	2	1.79	0
	<u> </u>	Land Only			
Municipality 1 Clarks Sumn			2	1.79	0
	etti Office Building	Commercial/Office	1	0.95	0
	nd Real Est. Lot Comb. 3	Land Only	1	1.72	
_	of Decker	Land Only	1	0.17	
	of Lampman	Land Only	1	0.68	
	of Schiavi	Land Only	1	0.00	
	Clarks Summit Tower	Other*	1	0.4	
Municipality 1		Oulei	6	4	0
Clifton	บเลเจ.		0	4	U
	of Jones	Single-Family Residential	2	10.03	0
	of Trifecta LLC	Land Only	2	42	
Lands	5	Lana Only	2	72	. 0

Covington

B & B Realty Land Dev. Bracey/Dunkin Donuts Covington Park Ph. 1 Lackawanna Coll. Env. Inst. Lands of Smerdon Lands of Storm Lands of VanBrunt Lands of VanBrunt Lands of VanBrunt Lands of VanBrunt Lands of Brown Land Only Lands of Caban Land Only Lands of Thomson #1/#2, LLC Woelkers Medical Office Building Lands of Thomson #1/#2, LLC Lands of Brown Lands of Thomson #1/#2, LLC Woelkers Medical Office Building Lands of Toolan Lands of Toolan Land Only Municipality Totals: Fell Lands of Balwin Lands of Balwin Lands of Hewlett Land Only Municipality Totals: Greenfield Burgio Lot Consolidation DeFazio Add-on Lot Lands of Bank Lands of Blank Single-Family Residential Lands of Blank Lands of Blank Single-Family Residential Lands of Healey Single-Family Residential Lands of Healey Single-Family Residential Lands of Healey Single-Family Residential Lands of White Single-Family Residential	1		
Covington Park Ph. 1 Lackawanna Coll. Env. Inst. Lands of Smerdon Single-Family Residential Lands of Storm Land Only Lands of Storm Land Only Municipality Totals: Dickson City Allen and Janice Jackson Subdivision Burgette Excavation LLC Lands of Brown Land Only Lands of Caban Land Only Municipality Totals: Dummore Bolus Building Lands of Thomson #1/#2, LLC Land Only Woelkers Medical Office Building Commercial/Office Municipality Totals: Fell Lands of Edwards Lands of Toolan Land Only Municipality Totals: Glenburn Lands of Balwin Lands of Hewlett Land Only Municipality Totals: Greenfield Burgio Lot Consolidation DeFazio Add-on Lot Land Only Lands of Blank Single-Family Residential Lands of Blank Lands of Blank Single-Family Residential Land Only Land Only Land Only Land Only Land Only Residential Land Only Land Only Land Only Land Only Land Only Land Only Residential Land Only Lands of Blank Single-Family Residential Lands of Grizzanti Single-Family Residential Lands of Healey Single-Family Residential Lands of Walczak Single-Family Residential Lands of White Single-Family Residential Single-Family Residential Single-Family Residential		10.95	5 0
Lackawanna Coll. Env. Inst. Lands of Smerdon Single-Family Residential Lands of Storm Land only Lands of VanBrunt Land Only Municipality Totals: Dickson City Allen and Janice Jackson Subdivision Burgette Excavation LLC Lands of Brown Land Only Lands of Caban Land Only Municipality Totals: Dunmore Bolus Building Lands of Thomson #1/#2, LLC Woelkers Medical Office Building Commercial/Office Municipality Totals: Fell Lands of Edwards Lands of Toolan Land Only Municipality Totals: Glenburn Lands of Balwin Lands of Hewlett Land Only Municipality Totals: Greenfield Burgio Lot Consolidation Land Only Land only Land only Kastawa Lot Combination Lands of Blank Lands of Blank Single-Family Residential Lands of Healey Single-Family Residential Lands of Walczak Single-Family Residential Lands of White Single-Family Residential	1	•	1 0
Lands of Smerdon Single-Family Residential Lands of Storm Land Only Municipality Totals: Dickson City Allen and Janice Jackson Subdivision Burgette Excavation LLC Industrial Lands of Brown Land Only Lands of Caban Land Only Municipality Totals: Dunmore Bolus Building Commercial/Office Lands of Thomson #1/#2, LLC Land Only Woelkers Medical Office Building Commercial/Office Lands of Todan Single-Family Residential Lands of Toolan Land Only Municipality Totals: Fell Lands of Bolwin Single-Family Residential Lands of Hewlett Land Only Municipality Totals: Greenfield Burgio Lot Consolidation Land Only Kastawa Lot Combination Land Only Lands of Blank Single-Family Residential Lands of Gizzanti Single-Family Residential Lands of Healey Single-Family Residential Lands of Healey Single-Family Residential Lands of Walczak Single-Family Residential Lands of Walczak Single-Family Residential Lands of Walczak Single-Family Residential Lands of White Single-Family Residential Lands of White Single-Family Residential Municipality Totals: Jefferson	1	413.7	7 0
Lands of Storm Lands of VanBrunt Land Only Municipality Totals: Dickson City Allen and Janice Jackson Subdivision Burgette Excavation LLC Lands of Brown Land Only Lands of Caban Land Only Lands of Caban Land Only Municipality Totals: Dunmore Bolus Building Commercial/Office Lands of Thomson #1/#2, LLC Lands of Thomson #1/#2, LLC Woelkers Medical Office Building Commercial/Office Municipality Totals: Fell Lands of Edwards Single-Family Residential Lands of Toolan Land Only Municipality Totals: Glenburn Lands of Balwin Single-Family Residential Lands of Hewlett Land Only Municipality Totals: Greenfield Burgio Lot Consolidation Land Only Kastawa Lot Combination Lands of Blank Single-Family Residential Lands of Blank Single-Family Residential Lands of Blank Single-Family Residential Lands of Healey Single-Family Residential Lands of Healey Single-Family Residential Lands of Healey Single-Family Residential Lands of Walczak Single-Family Residential Lands of Walczak Single-Family Residential Municipality Totals: Jefferson	1	3.6	3 0
Lands of VanBrunt Municipality Totals: Dickson City Allen and Janice Jackson Subdivision Burgette Excavation LLC Lands of Brown Lands of Caban Land Only Lands of Caban Municipality Totals: Dunmore Bolus Building Lands of Thomson #1/#2, LLC Land Only Woelkers Medical Office Building Commercial/Office Lands of Edwards Lands of Toolan Lands of Toolan Land Only Municipality Totals: Fell Lands of Edwards Single-Family Residential Lands of Hewlett Land Only Municipality Totals: Glenburn Lands of Balwin Lands of Hewlett Land Only Municipality Totals: Greenfield Burgio Lot Consolidation DeFazio Add-on Lot Kastawa Lot Combination Lands of Biank Single-Family Residential Lands of Biank Single-Family Residential Lands of Grizzanti Single-Family Residential Lands of Healey Single-Family Residential Lands of Walczak Single-Family Residential Lands of White Single-Family Residential	2	2.14	4 0
Municipality Totals: Dickson City Allen and Janice Jackson Subdivision Burgette Excavation LLC Lands of Brown Land Only Lands of Caban Land Only Municipality Totals: Dunmore Bolus Building Lands of Thomson #1/#2, LLC Woelkers Medical Office Building Commercial/Office Lands of Edwards Lands of Toolan Lands of Toolan Lands of Toolan Lands of Balwin Lands of Balwin Single-Family Residential Lands of Hewlett Land Only Municipality Totals: Greenfield Burgio Lot Consolidation DeFazio Add-on Lot Kastawa Lot Combination Lands of Blank Single-Family Residential Lands of Grizzanti Single-Family Residential Lands of Grizzanti Single-Family Residential Lands of Healey Single-Family Residential Single-Family Residential Lands of Healey Single-Family Residential Single-Family Residential Lands of Walczak Single-Family Residential	2	5.39	9 0
Dickson City Allen and Janice Jackson Subdivision Burgette Excavation LLC Lands of Brown Land Only Land Only Municipality Totals: Dunmore Bolus Building Commercial/Office Lands of Thomson #1/#2, LLC Woelkers Medical Office Building Commercial/Office Lands of Toolan Land Only Municipality Totals: Fell Lands of Edwards Lands of Toolan Land Only Municipality Totals: Glenburn Lands of Balwin Lands of Hewlett Land Only Municipality Totals: Greenfield Burgio Lot Consolidation DeFazio Add-on Lot Kastawa Lot Combination Lands of Blank Single-Family Residential Lands of Healey Single-Family Residential Lands of Healey Single-Family Residential Lands of Walczak Single-Family Residential Lands of Walczak Single-Family Residential Lands of Walczak Single-Family Residential	2	11.06	6 0
Allen and Janice Jackson Subdivision Burgette Excavation LLC Lands of Brown Land Only Lands of Caban Land Only Municipality Totals: Dunmore Bolus Building Commercial/Office Lands of Thomson #1/#2, LLC Land Only Woelkers Medical Office Building Commercial/Office Municipality Totals: Fell Lands of Edwards Lands of Toolan Land Only Municipality Totals: Glenburn Lands of Balwin Lands of Hewlett Land Only Municipality Totals: Greenfield Burgio Lot Consolidation DeFazio Add-on Lot Kastawa Lot Combination Lands of Blank Single-Family Residential Lands of Grizzanti Lands of Healey Single-Family Residential Lands of Walczak Single-Family Residential	10	447.84	0
Burgette Excavation LLC Lands of Brown Land Only Lands of Caban Municipality Totals: Dunmore Bolus Building Lands of Thomson #1/#2, LLC Land Only Woelkers Medical Office Building Commercial/Office Municipality Totals: Fell Lands of Edwards Lands of Toolan Land Only Municipality Totals: Glenburn Lands of Balwin Lands of Hewlett Land Only Municipality Totals: Greenfield Burgio Lot Consolidation Land Only Kastawa Lot Combination Lands of Blank Single-Family Residential Lands of Blank Single-Family Residential Lands of Blank Single-Family Residential Land Only Land Only Kastawa Lot Combination Land Only Land Only Lands of Blank Single-Family Residential Lands of Healey Single-Family Residential Lands of Healey Single-Family Residential Lands of Walczak Lands of Walczak Single-Family Residential Lands of Walczak Single-Family Residential Lands of Walczak Single-Family Residential			
Lands of Brown Lands of Caban Land Only Municipality Totals: Dunmore Bolus Building Lands of Thomson #1/#2, LLC Land Only Woelkers Medical Office Building Commercial/Office Municipality Totals: Fell Lands of Edwards Lands of Toolan Land Only Municipality Totals: Glenburn Lands of Balwin Lands of Hewlett Land Only Municipality Totals: Greenfield Burgio Lot Consolidation DeFazio Add-on Lot Lands of Blank Lands of Blank Lands of Grizzanti Lands of Healey Lands of Walczak Lands of Walczak Lands of White Municipality Totals: Grizenfield Single-Family Residential Lands of Blank Single-Family Residential Lands of Grizzanti Single-Family Residential Lands of Healey Single-Family Residential Lands of Walczak Single-Family Residential Lands of White Single-Family Residential Municipality Totals: Municipality Totals:	4	46.49	9 0
Lands of Caban Municipality Totals: Dunmore Bolus Building Lands of Thomson #1/#2, LLC Land Only Woelkers Medical Office Building Commercial/Office Municipality Totals: Fell Lands of Edwards Lands of Toolan Land Only Municipality Totals: Glenburn Lands of Balwin Lands of Hewlett Land Only Municipality Totals: Greenfield Burgio Lot Consolidation DeFazio Add-on Lot Lands of Blank Lands of Blank Lands of Grizzanti Lands of Healey Lands of Healey Lands of Walczak Lands of White Municipality Totals: Grigle-Family Residential Lands of Healey Single-Family Residential Lands of Walczak Lands of White Municipality Totals: Municipality Totals: Municipality Residential Lands of Walczak Single-Family Residential Lands of Walczak Single-Family Residential Lands of White Single-Family Residential	1	1.32	2 0
Municipality Totals: Dunmore Bolus Building Commercial/Office Lands of Thomson #1/#2, LLC Land Only Woelkers Medical Office Building Commercial/Office Municipality Totals: Fell Lands of Edwards Single-Family Residential Lands of Toolan Land Only Municipality Totals: Glenburn Lands of Balwin Single-Family Residential Lands of Hewlett Land Only Municipality Totals: Greenfield Burgio Lot Consolidation Land Only Kastawa Lot Combination Land Only Kastawa Lot Combination Land Only Lands of Blank Single-Family Residential Lands of Grizzanti Single-Family Residential Lands of Healey Single-Family Residential Lands of Walczak Single-Family Residential Municipality Totals: Municipality Totals: Municipality Totals: Jefferson	2	2.58	3 0
Dunmore Bolus Building Commercial/Office Lands of Thomson #1/#2, LLC Land Only Woelkers Medical Office Building Commercial/Office Municipality Totals: Fell Lands of Edwards Single-Family Residential Lands of Toolan Land Only Municipality Totals: Glenburn Lands of Balwin Single-Family Residential Lands of Hewlett Land Only Municipality Totals: Greenfield Burgio Lot Consolidation Land Only Masawa Lot Combination Land Only Kastawa Lot Combination Land Only Lands of Blank Single-Family Residential Lands of Grizzanti Single-Family Residential Lands of Healey Single-Family Residential Lands of Walczak Single-Family Residential Lands of White Single-Family Residential Municipality Totals: Municipality Totals: Jefferson	3	4.48	3 0
Bolus Building Commercial/Office Lands of Thomson #1/#2, LLC Land Only Woelkers Medical Office Building Commercial/Office Municipality Totals: Fell Lands of Edwards Single-Family Residential Lands of Toolan Land Only Municipality Totals: Glenburn Lands of Balwin Single-Family Residential Lands of Hewlett Land Only Municipality Totals: Greenfield Burgio Lot Consolidation Land Only DeFazio Add-on Lot Land Only Kastawa Lot Combination Land Only Lands of Blank Single-Family Residential Lands of Grizzanti Single-Family Residential Lands of Healey Single-Family Residential Lands of Walczak Single-Family Residential Lands of White Single-Family Residential Municipality Totals: Municipality Totals: Jefferson	10	54.87	0
Lands of Thomson #1/#2, LLC Woelkers Medical Office Building Commercial/Office Municipality Totals: Fell Lands of Edwards Lands of Toolan Land Only Municipality Totals: Glenburn Lands of Balwin Lands of Hewlett Land Only Municipality Totals: Greenfield Burgio Lot Consolidation DeFazio Add-on Lot Kastawa Lot Combination Lands of Blank Lands of Grizzanti Lands of Grizzanti Lands of Healey Single-Family Residential Lands of Healey Single-Family Residential Lands of Walczak Single-Family Residential Lands of White Single-Family Residential Municipality Totals: Municipality Totals: Municipality Totals: Municipality Totals: Jefferson			
Woelkers Medical Office Building Municipality Totals: Fell Lands of Edwards Lands of Toolan Land Only Municipality Totals: Glenburn Lands of Balwin Lands of Hewlett Land Only Municipality Totals: Greenfield Burgio Lot Consolidation DeFazio Add-on Lot Land Only Kastawa Lot Combination Lands of Blank Single-Family Residential Land Only Kastawa Lot Combination Land Only Land Only Lands of Blank Single-Family Residential Lands of Grizzanti Single-Family Residential Lands of Healey Single-Family Residential Lands of Walczak Lands of White Single-Family Residential Municipality Totals: Municipality Totals: Jefferson	1	0.75	5 0
Municipality Totals: Fell Lands of Edwards Lands of Toolan Land Only Municipality Totals: Glenburn Lands of Balwin Lands of Hewlett Land Only Municipality Totals: Greenfield Burgio Lot Consolidation DeFazio Add-on Lot Kastawa Lot Combination Lands of Blank Single-Family Residential Lands of Grizzanti Single-Family Residential Lands of Healey Single-Family Residential Lands of Walczak Single-Family Residential Lands of Walczak Single-Family Residential Lands of White Single-Family Residential Municipality Totals: Municipality Totals: Jefferson	2	27.38	3 0
Fell Lands of Edwards Land Only Municipality Totals: Glenburn Lands of Hewlett Land Only Municipality Totals: Greenfield Burgio Lot Consolidation DeFazio Add-on Lot Kastawa Lot Combination Lands of Blank Single-Family Residential Lands of Grizzanti Single-Family Residential Lands of Hewlett Single-Family Residential Lands of Healey Single-Family Residential Lands of Walczak Single-Family Residential Lands of Walczak Single-Family Residential Lands of White Single-Family Residential Municipality Totals: Municipality Totals:	1	0.65	5 0
Lands of Edwards Land Only Municipality Totals: Glenburn Lands of Hewlett Land Only Municipality Totals: Greenfield Burgio Lot Consolidation DeFazio Add-on Lot Kastawa Lot Combination Lands of Blank Single-Family Residential Lands of Grizzanti Lands of Grizzanti Single-Family Residential Lands of Healey Single-Family Residential Lands of Walczak Single-Family Residential Lands of Walczak Single-Family Residential Single-Family Residential Lands of Walczak Single-Family Residential	4	28.78	0
Lands of Toolan Municipality Totals: Glenburn Lands of Balwin Lands of Hewlett Land Only Municipality Totals: Greenfield Burgio Lot Consolidation DeFazio Add-on Lot Land Only Kastawa Lot Combination Land Only Lands of Blank Single-Family Residential Lands of Grizzanti Single-Family Residential Lands of Healey Single-Family Residential Lands of Walczak Single-Family Residential Single-Family Residential Lands of White Single-Family Residential			
Municipality Totals: Glenburn Lands of Balwin Lands of Hewlett Land Only Municipality Totals: Greenfield Burgio Lot Consolidation DeFazio Add-on Lot Land Only Kastawa Lot Combination Land Only Lands of Blank Single-Family Residential Lands of Grizzanti Single-Family Residential Lands of Healey Single-Family Residential Lands of Walczak Single-Family Residential	3	3.23	
Glenburn Lands of Balwin Lands of Hewlett Land Only Municipality Totals: Greenfield Burgio Lot Consolidation DeFazio Add-on Lot Land Only Kastawa Lot Combination Land Only Lands of Blank Single-Family Residential Lands of Grizzanti Single-Family Residential Lands of Healey Single-Family Residential Lands of Walczak Single-Family Residential	2	0.08	
Lands of Balwin Lands of Hewlett Land Only Municipality Totals: Greenfield Burgio Lot Consolidation DeFazio Add-on Lot Kastawa Lot Combination Land Only Lands of Blank Lands of Grizzanti Single-Family Residential Lands of Healey Single-Family Residential Lands of Walczak Lands of Walczak Single-Family Residential Single-Family Residential Single-Family Residential Lands of Walczak Single-Family Residential Single-Family Residential Lands of White Single-Family Residential Municipality Totals: Jefferson	5	3.31	0
Lands of Hewlett Municipality Totals: Greenfield Burgio Lot Consolidation DeFazio Add-on Lot Kastawa Lot Combination Land Only Lands of Blank Lands of Grizzanti Lands of Healey Single-Family Residential Lands of Walczak Single-Family Residential Lands of Walczak Single-Family Residential Single-Family Residential Lands of Walczak Single-Family Residential Single-Family Residential Lands of White Single-Family Residential Municipality Totals:	2	0.0	
Municipality Totals: Greenfield Burgio Lot Consolidation Land Only DeFazio Add-on Lot Land Only Kastawa Lot Combination Land Only Lands of Blank Single-Family Residential Lands of Grizzanti Single-Family Residential Lands of Healey Single-Family Residential Lands of Walczak Single-Family Residential Lands of White Single-Family Residential Municipality Totals: Jefferson	2	8.8	
Greenfield Burgio Lot Consolidation DeFazio Add-on Lot Kastawa Lot Combination Land Only Lands of Blank Single-Family Residential Lands of Grizzanti Single-Family Residential Lands of Healey Single-Family Residential Lands of Walczak Single-Family Residential Single-Family Residential Single-Family Residential Single-Family Residential Single-Family Residential Single-Family Residential Municipality Totals: Jefferson	2	97.2	
Burgio Lot Consolidation DeFazio Add-on Lot Land Only Kastawa Lot Combination Land Only Lands of Blank Single-Family Residential Lands of Grizzanti Single-Family Residential Lands of Healey Single-Family Residential Lands of Walczak Single-Family Residential Single-Family Residential Single-Family Residential Single-Family Residential Single-Family Residential Municipality Totals: Jefferson	4	106	0
DeFazio Add-on Lot Kastawa Lot Combination Land Only Lands of Blank Single-Family Residential Lands of Grizzanti Single-Family Residential Lands of Healey Single-Family Residential Lands of Walczak Single-Family Residential Single-Family Residential Single-Family Residential Single-Family Residential Municipality Totals: Jefferson	1	0.42	2 0
Kastawa Lot Combination Land Only Lands of Blank Single-Family Residential Lands of Grizzanti Single-Family Residential Lands of Healey Single-Family Residential Lands of Walczak Single-Family Residential Lands of White Single-Family Residential Municipality Totals: Jefferson	2	0.14	
Lands of Blank Single-Family Residential Municipality Totals: Jefferson	1	17.4	
Lands of Grizzanti Single-Family Residential Lands of Healey Single-Family Residential Lands of Walczak Single-Family Residential Single-Family Residential Single-Family Residential Municipality Totals: Jefferson	2	1.57	
Lands of Healey Single-Family Residential Lands of Walczak Single-Family Residential Single-Family Residential Single-Family Residential Municipality Totals: Jefferson	2		1 0
Lands of Walczak Single-Family Residential Lands of White Single-Family Residential Municipality Totals: Jefferson	3	100	
Lands of White Single-Family Residential Municipality Totals: Jefferson	3	45.4	
Municipality Totals: Jefferson	2	46.33	
Jefferson	16		
	10	212.27	U
- · · · U	1	4.6	6 0
Lands of Bedford Single-Family Residential	2	4.37	
Lands of Black Land Only	1	0.9	
Lands of Canterbury Single-Family Residential	2	5.3	
Lands of Conlin Land Only	2	2.93	
Lands of Cummings Land Only	2	33.83	
Lands of Ehrich Land Only	1	0.72	

Municipality	Sub/Dev Name	Development Type	Lots/Units	Acreage	New Roads (I
Lands	s of Elston	Single-Family Residential	6	22.66	0
Lands	s of Romaniello	Single-Family Residential	2	15.02	2 0
Lands	s of Spangenberg	Land Only	1	1.36	0
Lands	s of Zeiler	Single-Family Residential	2	7.5	0
Moos	ic Lakes Subdivision	Single-Family Residential	13	20.95	1050
Municipality	Totals:		35	120.15	1050
Jermyn					
Lands	s of C.F. Realty	Land Only	1	0.52	2 0
Municipality	Totals:		1	0.52	0
Jessup					
Jessu	up Technology Incubator Building	Commercial/Office	1	13.64	
Lands	s of Arnoni	Land Only	1	0.69	0
Lands	s of Ermel	Land Only	2		0
Lands	s of Phillips Trust	Land Only	2	0.18	3 0
Techr	nology Incubator Building	Commercial/Office	1	13.64	0
Municipality	Totals:		7	28.15	0
Madison					
Fiera	mosca Land Development	Single-Family Residential	1	18.57	0
Kevin	May Subdivision	Land Only	2	4.25	5 0
Lands	s of Kogan	Single-Family Residential	1	25.52	2 0
Lands	s of Lee	Land Only	2	62.33	0
Lands	s of Mele Enterprises	Land Only	2	28.91	0
Robe	rt Matchulat Subdivision	Land Only	2	1.44	0
Municipality	Totals:		10	141.02	0
Moosic					
Geisi	nger Glenmaura Clinic	Commercial/Office	1	11.6	0
Lands	s of Connor	Land Only	2	0.18	0
Lands	s of Holmes & O'Hearn	Land Only	2	1.1	0
Lands	s of Woehrle	Land Only	1	0.27	0
Municipality	Totals:		6	13.15	0
Moscow					
Lands	s of Mendicino	Land Only	2	2.6	0
Municipality	Totals:		2	2.6	0
Newton					
Coun	tryside Community Church	Other*	1	17.87	0
Kelly	Subdivision	Single-Family Residential	8	23.13	500
Lands	s of Gilpin	Land Only	2	1.3	0
Lands	s of Kessler & Murtaj	Land Only	2	22.33	0
Lands	s of Kostiak & Phillips	Land Only	4	88.26	0
Lands	s of Roy & Thompson	Land Only	3	2.3	0
Lands	s of Thompson	Single-Family Residential	2	12.93	0
Municipality	Totals:		22	168.12	500
Old Forge					
Arcar	o & Genell Addition - Rev	Commercial/Office	1	0.34	0
Lands	s of Beatrice Litwak Estate	Land Only	1	8.0	3 0

Municipality	y Sub/Dev Name	Development Type	Lots/Units	Acreage	New Roads (I
La	ands of Gillette	Land Only	2	0.26	0
La	ands of Graziano	Land Only	3	0.96	0
La	inds of Hynoski-Strenkoski	Land Only	2	0.51	0
La	inds of Popple	Land Only	3	81.69	0
La	inds of Scavo	Land Only	1	0.1	0
La	ands of Wastak & Reviello	Land Only	2	0.31	0
Municipa	lity Totals:		15	84.97	0
Olyphant					
La	ands of Geoffroy	Land Only	2	1.03	0
La	ands of Piccini	Land Only	1	0.64	. 0
Tiç	ger Tours Bus Garage	Commercial/Office	1	2	. 0
Municipa	lity Totals:		4	3.67	0
Ransom					
Fa	alling Springs Estates Phase 1 Final	Single-Family Residential	22	340.51	6742
La	ands of Borek	Single-Family Residential	2	9.81	0
La	inds of Richards Estate	Single-Family Residential	4	242.26	0
La	inds of Sabia	Single-Family Residential	2	46.7	0
Ra	ansom Recreational Shooting Sports	Commercial/Office	1	614.52	. 0
Municipa	lity Totals:		31	1253.8	6742
Roaring E	Brook				
Da	aria Development - Rev	Single-Family Residential	4	14.12	190
La	ands of Erhard	Land Only	2	7.18	0
	lity Totals:		6	21.3	190
Scott La	ands of Ciotti - Rev	Land Only	2	0.69	0
	ands of Clark	Single-Family Residential	2	5.1	
	ands of Holly	Single-Family Residential	2	5.17	
	ands of Maiolatesi Farms	Land Only	4	35	
	ands of Popovich	Single-Family Residential	2	139.97	
	erizon Wireless - Chap. Lake	Other*	1	0.23	
	lity Totals:	Other	13		• • • • • • • • • • • • • • • • • • •
Scranton			13	186.16	U
	H Self-Storage Sub & LD	Commercial/Office	2	1.43	0
	tegrated Marketing Solutions- Sonic Res	Commercial/Office	1	0.83	
	anton Office Building	Commercial/Office	1	0.26	
	ands of Andres	Land Only	2	0.48	
	ands of Palares	Land Only	2	0.40	
	ands of Burns II	Land Only	2	0.19	
	ands of Chomko	Land Only	1	0.96	
	ands of Fisch	Land Only	2	0.34	
	ands of Franceschelli	Land Only	1	1.13	
	ands of Johnson	•	2	0.55	
La		Land Only			
1 -	inds of Kevin Pugh & Lana Fishel	Commercial/Office	2	0.91	0

Municipality	Sub/Dev Name	Development Type	Lots/Units	Acreage	New Roads (I
Lands of Moosic Realty		Land Only	2	1.09	0
Lands of O'Brien		Land Only	2	2	. 0
Lands of Pellegrino		Single-Family Residential	2	1.1	0
Lands of Von Bergen		Multi-Family Residential	2	0.13	0
N & D Realty, LLC		Industrial	1	1.06	0
Tobyha	nna Fed. Credit Union	Commercial/Office	1	1.04	. 0
Univers	ity of Scranton Lands	Land Only	2	1.24	. 0
Univers	ity of Scranton Upper Class Resid	Multi-Family Residential	1	1.24	. 0
Woodla	and Dormitory Buildings	Other*	12	2.32	. 0
Municipality Totals:			44	18.71	0
South Abingt					
Lands o	of Good Shepherd Corp.	Land Only	2	101.37	0
Lands o	of Jackson	Land Only	2	1.9	0
Lands o	of Swoboda	Single-Family Residential	2	0.71	0
Pondvie	ew Subdivision Ph. III	Single-Family Residential	2	3.1	0
Municipality Totals:		8	107.08	0	
Springbrook					
Lands o	of Delhagen	Land Only	2	19.03	0
Lands o	of Gensel	Land Only	2	10.75	0
Lands o	of Gintoff	Land Only	1	27.93	0
Lands o	of Nicosia & Messarosh	Land Only	3	91.46	0
Municipality Totals:			8	149.17	0
Taylor					
Kearne	y Project	Multi-Family Residential	3	0.19	0
Lands o	of DiRienzo & Rowinski	Land Only	2	17.1	0
Rockled	dge Mobile Homes, Inc.	Land Only	2	19.2	0
Third St	treet Subdivision	Single-Family Residential	6	4.3	0
Municipality Totals:			13	40.79	0
Thornhurst					
Bowsfie	eld Lot Consolidation	Single-Family Residential	1	1.03	0
Municipality Totals:			1	1.03	0
Throop					
Mid-Val	lley Elementary School Additions	Other*	1	32.49	0
	side Estates Phase II	Single-Family Residential	62	26	3900
Municipality Totals:			63	58.49	3900
Vandling					
Maple Ridge Estates Lot Comb Land Only			1	41.04	
Municipality Totals:			1	41.04	0
Annual Totals:			386	3681.37	12382